
Land & Timber 28 0 Highway B Ellington, MO 63638

\$61,600 28± Acres Reynolds County









Land & Timber 28

Ellington, MO / Reynolds County

SUMMARY

Address

0 Highway B

City, State Zip

Ellington, MO 63638

County

Reynolds County

Type

Hunting Land, Recreational Land, Lot

Latitude / Longitude

37.3364 / -91.1097

Taxes (Annually)

439

Acreage

28

Price

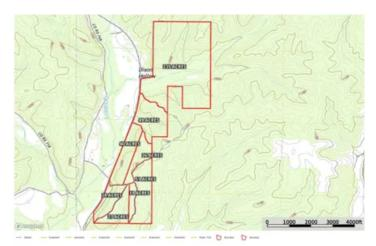
\$61,600

Property Website

https://livingthedreamland.com/property/land-timber-28-reynolds-missouri/68912/











Land & Timber 28 Ellington, MO / Reynolds County

PROPERTY DESCRIPTION

Discover the perfect outdoor retreat in the heart of the Ozark Mountains! This 28-acre turnkey property near Ellington, MO, is ready for your recreational dreams. Navigate the property with ease, whether for hunting, hiking, or exploring. Choose your own food plot that is optimal for wildlife attraction. Each tract comes with a high-quality hunting blind, ready for use. Excellent habitat for deer and turkey makes this a hunter's haven. Close to premier fishing spots, crystal-clear rivers, and endless outdoor activities. Perfect for hunting, fishing, and enjoying all the beauty of the Ozarks. Don't miss this opportunity to own your slice of Missouri paradise!



Land & Timber 28 Ellington, MO / Reynolds County





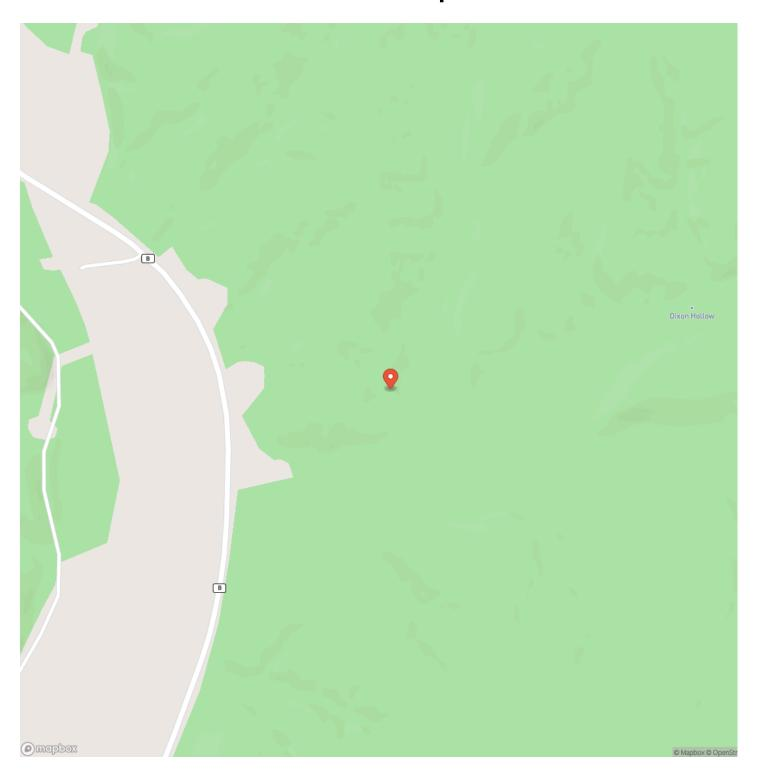






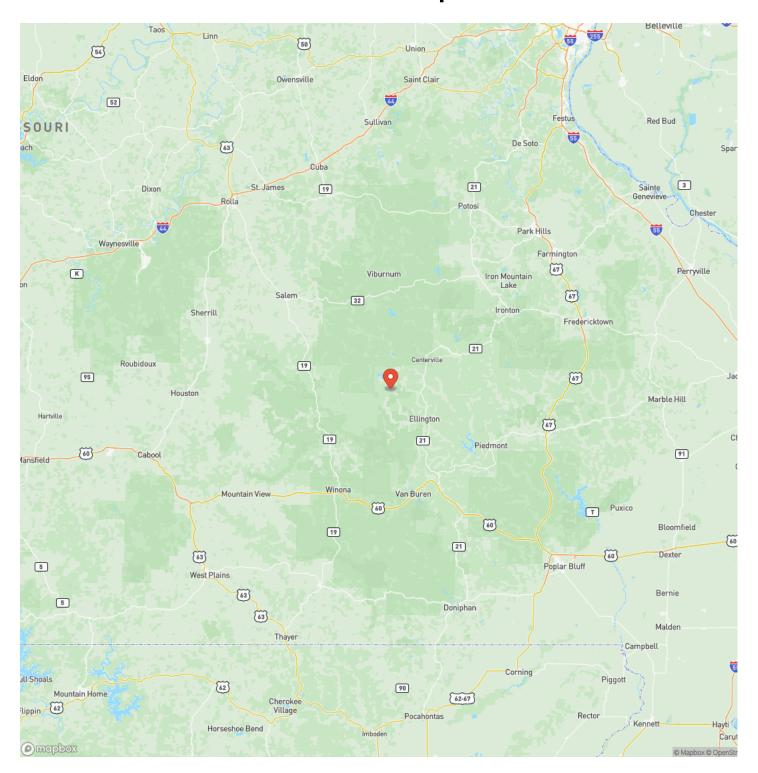


Locator Map



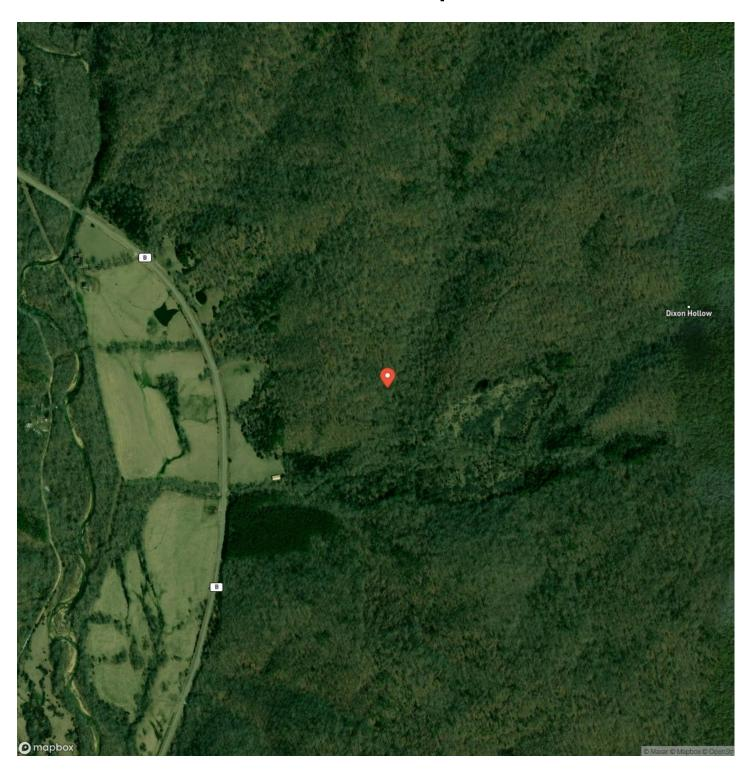


Locator Map





Satellite Map





Land & Timber 28 Ellington, MO / Reynolds County

LISTING REPRESENTATIVE For more information contact:



Representative

D.W. Hindman

Mobile

(314) 486-3500

Office

(855) 289-3478

Email

dwlivingthedream@gmail.com

Address

515 S Franklin

City / State / Zip

Cuba, MO 63005

NOTES		



<u>IOTES</u>	



DISCLAIMERS

Information in this brochure is provided solely for information purposes and does not constitute an offer to sell or advertise real estate outside the states in which broker or agent licensed. The information presented has been obtained from sources deemed to be reliable, but is not guaranteed or warranted by the agent, broker, or the sellers of these properties. This offering is subject to errors, omissions, prior sale, price change, correction or withdrawal from the market without notice. All references to age, square footage, income, expenses, acreage, carrying capacity, and land classification, etc. are approximate. Prospective buyers are chargeable with and expected to conduct their own independent investigation of the information and the property and to rely only on those results. Sellers reserve the right to accept or reject any and all offers without liability to any buyer or cooperating broker.

Maps are provided for illustration purposes only, the accuracy is not warranted. Parcels on interactive maps are not adjusted to match aerial backgrounds. This information is for reference purposes only and is not a legal document. Data maps contain errors. The seller and seller's agent are making known to all potential buyers that there may be variations between the location of the existing fence lines and the legal description of the deeded property. Seller and seller's agent make no warranties with regard to the location of the fence lines in relationship to the deeded property lines, nor does the Seller make any warranties or representations with regard to the specific acreage contained within the fenced property lines. Seller is selling the property in an "as is" condition, which includes the location of the fences as they exist. Boundaries shown on the accompanying maps are approximate, based on county parcel data. The maps are not to scale. The accuracy of the maps is not guaranteed. Prospective buyers are encouraged to verify fence lines, deeded property lines and acreages using a licensed surveyor at their own expense.



MORE INFO ONLINE:

Living The Dream Outdoor Properties 6484 North Service Rd. Leasburg, MO 65535 (855) 289-3478 https://livingthedreamland.com/

