Red Rock 175 Red Rock Road Mcarthur, CA 96056

\$150,000 10± Acres Modoc County









### Red Rock Mcarthur, CA / Modoc County

### **SUMMARY**

**Address** 

175 Red Rock Road

City, State Zip

Mcarthur, CA 96056

County

**Modoc County** 

Type

Recreational Land

Latitude / Longitude

41.18749 / -121.373627

Acreage

10

Price


\$150,000

**Property Website** 

https://www.landleader.com/property/red-rock-modoc-california/67379









### Red Rock Mcarthur, CA / Modoc County

### **PROPERTY DESCRIPTION**

Simply beautiful! This level 10.4-acre property lays under mature oaks and pines. Power, water well and septic are in and ready for your imagination. Small barn and a few small outbuildings are already in place. Plus, a unique outdoor shower! Several homesite areas, think of the fun it will be to find your perfect location. A seasonal stream passes through the property. The land appears to be fairly free of rocks, great garden and pasture opportunity. Located in Modoc County at the end of Red Rock Road, privacy is a nice incentive. Backs up to BLM land to the west.

#### Property Highlights:

- End of road privacy
- Backs up to BLM land
- Suprise Valley Power
- Water well with 1 HP pump, 15 GPM, pressure tank and frost-free hydrant
- Septic was in place when current owner purchased the property therefore has no knowledge of condition
- Level with a mixture of young and mature oaks, pines, cedars and junipers
- Numerous log type outbuildings
- Some decorative split rail fencing









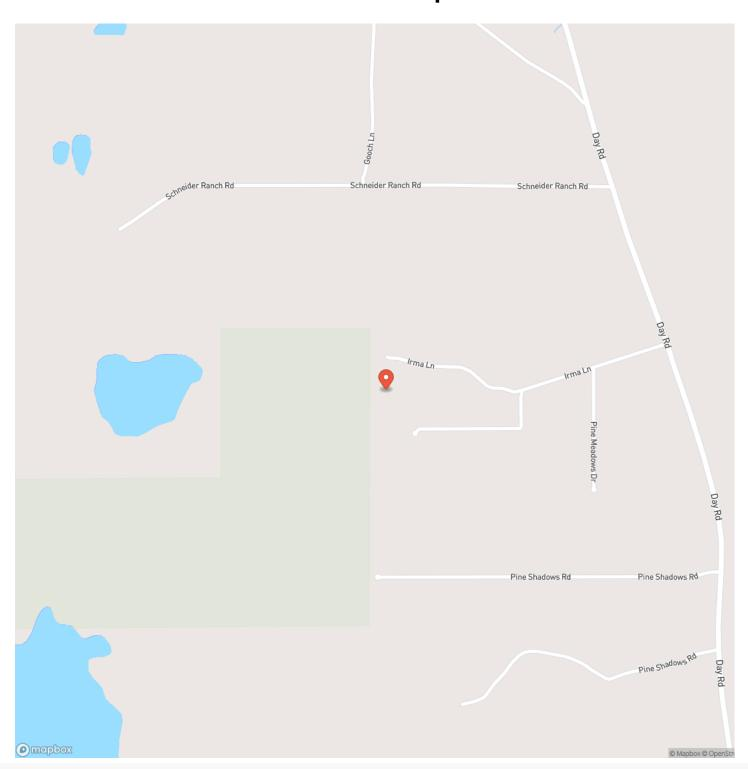








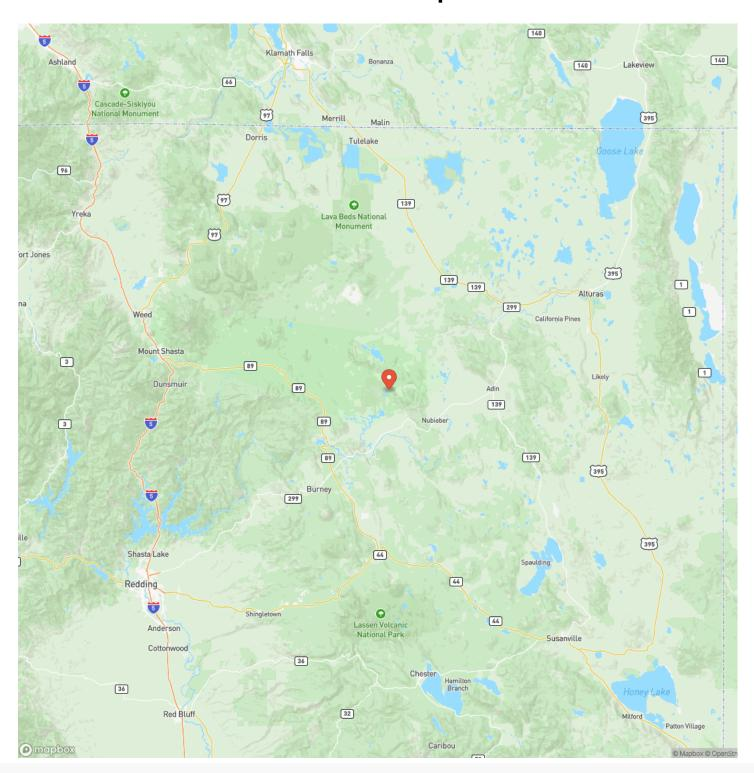
# **Locator Map**





## **MORE INFO ONLINE:**

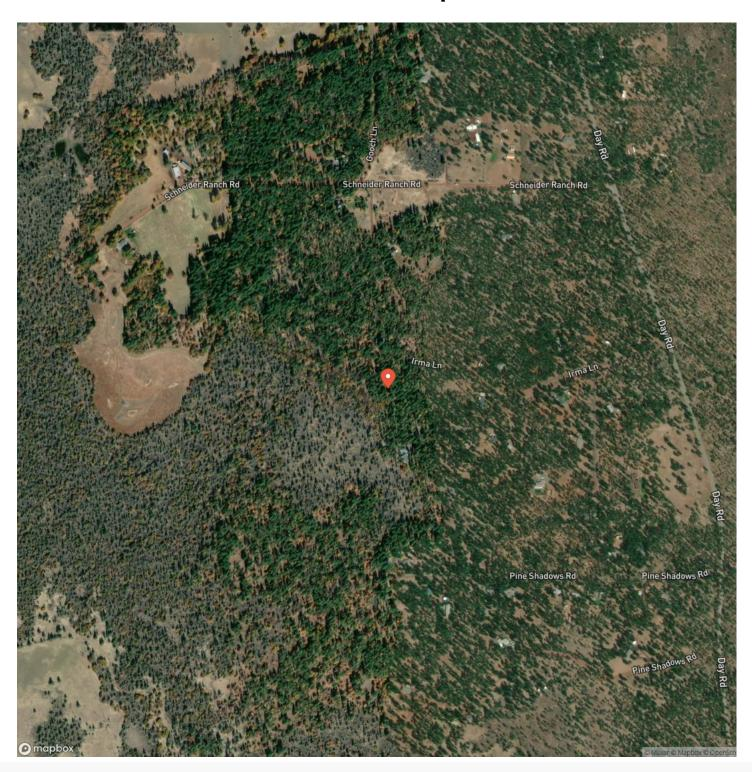
# **Locator Map**





# MORE INFO ONLINE:

# **Satellite Map**





# LISTING REPRESENTATIVE For more information contact:



### Representative

Sara Small

### Mobile

(530) 262-2942

#### Office

(530) 336-6869

#### Email

sarasmall1996@gmail.com

### **Address**

### City / State / Zip

Vacaville, CA 95688

<u>NOTES</u>			



<u>NOTES</u>	
	_
	_
	_
	_
	_
	_
	_
	_
	_
	_
	_
	_
	_
	_
	_
	_
	_



#### **DISCLAIMERS**

Information in this brochure is provided solely for information purposes and does not constitute an offer to sell or advertise real estate outside the states in which broker or agent licensed. The information presented has been obtained from sources deemed to be reliable, but is not guaranteed or warranted by the agent, broker, or the sellers of these properties. This offering is subject to errors, omissions, prior sale, price change, correction or withdrawal from the market without notice. All references to age, square footage, income, expenses, acreage, carrying capacity, and land classification, etc. are approximate. Prospective buyers are chargeable with and expected to conduct their own independent investigation of the information and the property and to rely only on those results. Sellers reserve the right to accept or reject any and all offers without liability to any buyer or cooperating broker.

Maps are provided for illustration purposes only, the accuracy is not warranted. Parcels on interactive maps are not adjusted to match aerial backgrounds. This information is for reference purposes only and is not a legal document. Data maps contain errors. The seller and seller's agent are making known to all potential buyers that there may be variations between the location of the existing fence lines and the legal description of the deeded property. Seller and seller's agent make no warranties with regard to the location of the fence lines in relationship to the deeded property lines, nor does the Seller make any warranties or representations with regard to the specific acreage contained within the fenced property lines. Seller is selling the property in an "as is" condition, which includes the location of the fences as they exist. Boundaries shown on the accompanying maps are approximate, based on county parcel data. The maps are not to scale. The accuracy of the maps is not guaranteed. Prospective buyers are encouraged to verify fence lines, deeded property lines and acreages using a licensed surveyor at their own expense.



**MORE INFO ONLINE:** 

California Outdoor Properties, Inc Serving California Vacaville, CA 95688 (707) 455-4444 californiaoutdoorproperties.com

