Imnaha River Ranch 66056 Upper Imnaha Rd Imnaha, OR 97842

\$2,495,000 465.650± Acres Wallowa County









SUMMARY

Address

66056 Upper Imnaha Rd

City, State Zip

Imnaha, OR 97842

County

Wallowa County

Туре

Recreational Land, Farms, Hunting Land, Ranches, Residential Property, Riverfront, Timberland, Horse Property

Latitude / Longitude

45.441969 / -116.786203

Taxes (Annually)

2582

Dwelling Square Feet

3000

Bedrooms / Bathrooms

4/2

Acreage

465.650

Price

\$2,495,000

Property Website

https://www.landleader.com/property/imnaha-river-ranch-wallowa-oregon/62201









PROPERTY DESCRIPTION

Imnaha River RanchPropertyBullet Points:

- -465.65 +-total Acres.
- -Located 9.5 miles from Imnaha, OR and 40 miles from Joseph, OR.
- -Approximately .55 miles of private Imnaha River Frontage, 1.75 +-miles of creeks.
- -Abundant hunting opportunities forupland game birds, black bear, mule deer, whitetaildeer, and Rocky Mountain elk.
- -Qualifies for up to two Landowner Preference (LOP) tags for each deer and elk season.
- -Outstanding fishery for rainbow trout, bull trout, white fish, and salmon.
- -Approximately 88 acres of water rights.-Tastefully built 2,601 square foot log home and multiple outbuilding

The opportunity has come to own the ultimate hunting and fishing property located in a very desirable area within Northeast Oregon. In one single day, you can harvest a trophy buck, a limit of multiple upland game bird species, and catch a limit of trout all without leaving the property. Top it off with tasteful improvements and you have the Imnaha River Ranch!

The Imnaha River Ranch is located on the picturesque Imnaha River approximately 9.5 miles South of the small town of Imnaha itself. The ranch is bordered by public lands to the East where Hells Canyon and the Seven Devils mountain range span for many miles until civilization starts again. Approximately forty miles away from the Imnaha River Ranch is the town of Joseph, OR which is famed for its beauty and many events/activities that happen there. Ride your UTV into the small town of Imnaha and have a burger at the famed Imnaha Store and Tavern where you can exchange hunting stories among all the other locals. Most everyone who witnesses this area dreams of owning land here!

The property is made up of approximately .55 miles of private river frontage with some great pockets for catching fish. Also on the ranch are irrigated hay fields, rolling grassy hills, and deep timbered draws. In addition to the Imnaha River, Schleur Creek, Spring Creek, Adams Creek, College Creek, and multiple springs provide abundant water resources supplying adequate water for game, livestock, and 88 acres of water rights. A road system provides great access throughout most of the ranch.

The Imnaha River is one of Oregon's best kept secrets when it comes to fishing. The lower section of the river (below the Imnaha River Ranch) is very well-known for steelhead. The ranch itself offers abundant opportunities for rainbow trout, bull trout, white fish, and on some years, salmon (buyer to confirm current fishing regulations with Oregon Department of Fish and Wildlife (ODFW)). Whitetail deer, mule deer, and rocky mountain elk are abundant on the ranch which qualifies for up to two Landowner Preference (LOP) tags (Buyer to confirm with ODFW). Other hunting opportunities are black bear, chukar, Hungarian partridge, turkey, rough grouse, blue grouse, Rocky Mountain quail, and predators.

The improvements are well built and maintained throughout the years. A very tastefully designed log home sits on a bluff overlooking the green hay meadows. The 2,601 sq. ft. home consists of two bedrooms, a large sleeping loft, two bathrooms, and a walk-in game cooler. There are also ten other outbuildings consisting of barns, hay and equipment storage, a sop area, and more.

This is a great opportunity to own of the finest properties in the area. Property of this quality are rarely available for purchase. Don't miss your chance to make it your own. Contact the listing agent for more information today.

*All prospective buyers must be prequalified prior to entry.











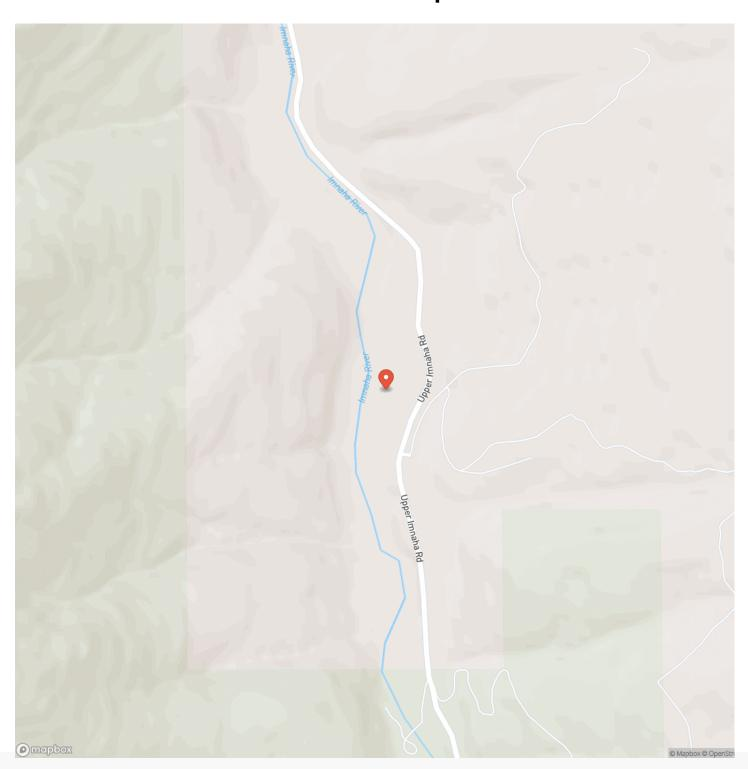






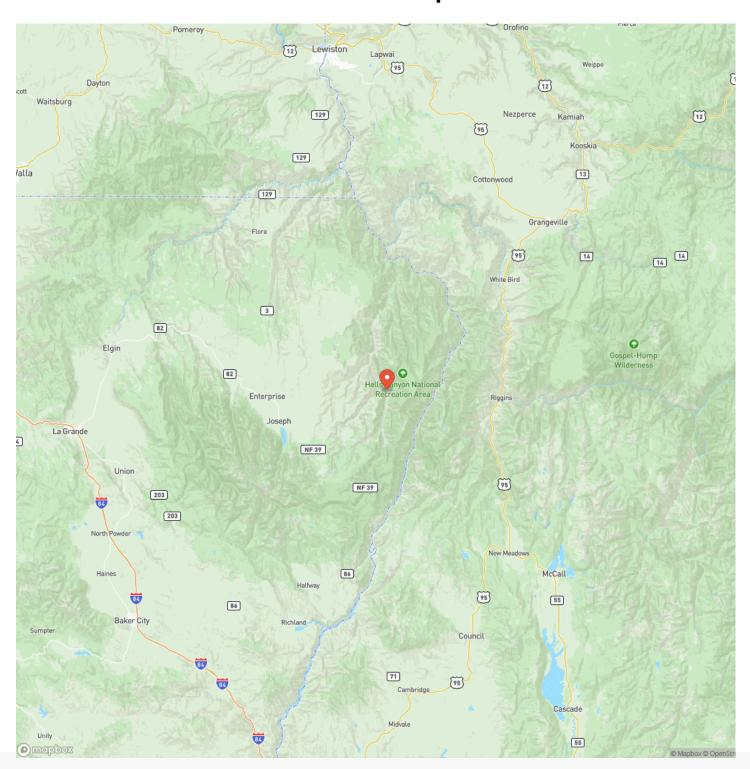


Locator Map






Locator Map





Satellite Map





LISTING REPRESENTATIVE For more information contact:



Representative

David Smith

Mobile

(509) 540-4708

Office

(509) 540-4708

Email

david@landandwildlife.com

Address

City / State / Zip

, OR 97701

NOTES			



NOTES	



DISCLAIMERS

Information in this brochure is provided solely for information purposes and does not constitute an offer to sell or advertise real estate outside the states in which broker or agent licensed. The information presented has been obtained from sources deemed to be reliable, but is not guaranteed or warranted by the agent, broker, or the sellers of these properties. This offering is subject to errors, omissions, prior sale, price change, correction or withdrawal from the market without notice. All references to age, square footage, income, expenses, acreage, carrying capacity, and land classification, etc. are approximate. Prospective buyers are chargeable with and expected to conduct their own independent investigation of the information and the property and to rely only on those results. Sellers reserve the right to accept or reject any and all offers without liability to any buyer or cooperating broker.

Maps are provided for illustration purposes only, the accuracy is not warranted. Parcels on interactive maps are not adjusted to match aerial backgrounds. This information is for reference purposes only and is not a legal document. Data maps contain errors. The seller and seller's agent are making known to all potential buyers that there may be variations between the location of the existing fence lines and the legal description of the deeded property. Seller and seller's agent make no warranties with regard to the location of the fence lines in relationship to the deeded property lines, nor does the Seller make any warranties or representations with regard to the specific acreage contained within the fenced property lines. Seller is selling the property in an "as is" condition, which includes the location of the fences as they exist. Boundaries shown on the accompanying maps are approximate, based on county parcel data. The maps are not to scale. The accuracy of the maps is not guaranteed. Prospective buyers are encouraged to verify fence lines, deeded property lines and acreages using a licensed surveyor at their own expense.



Land and Wildlife LLC
Serving Oregon, Washington, and Idaho
Medford, OR 97504
(866) 559-3478
https://www.landleader.com/brokerage/land-and-wildlife-llc

