
Sycan Marsh Recreational Property 0 Sycan Marsh Paisley, OR 97636

**\$275,000** 320± Acres Lake County









### **MORE INFO ONLINE:**

#### **SUMMARY**

**Address** 0 Sycan Marsh

**City, State Zip** Paisley, OR 97636

**County** Lake County

**Type** Recreational Land, Hunting Land

**Latitude / Longitude** 42.693763 / -120.546083

Taxes (Annually) 1730

**Acreage** 320

**Price** \$275,000

#### **Property Website**

https://www.landleader.com/property/sycan-marsh-recreationalproperty-lake-oregon/56565





#### **MORE INFO ONLINE:**

#### **PROPERTY DESCRIPTION**

Welcome to the Sycan Marsh Recreational Retreat! This property comprises two separate tax lots equalling 320 acres in the heart of south-central Oregon. This remote property situated on the East-Central side of the Sycan Marsh offers expansive views of the valley and is adjacent to thousands of acres of Nature Conservancy and National Forest Service Lands.

Located approximately 40 to 60 minutes to Summer Lake, Silver Lake and the town of Paisley, this property provides an excellent base camp to explore a wide variety of the high desert ecosystems the Oregon Outback offers. Whether you are looking for a place to big game hunt, fish, stage ATV's for endless off-roading, or just a place to appreciate uninterrupted silence and solitude (besides the constant songs of the Sycan Marsh) this property will check most of the boxes.

Located less than an hour to the legendary Cowboy Dinner Tree just outside of Silver Lake, The coveted Summer Lake Hotsprings, as well as the Paisley Pioneer one of Oregon's oldest taverns at 141 years old there are some truly unique amenities not far off the beaten path.

Don't miss out on this opportunity to have your little piece of the Oregon Outback!

LOP Tags may be eligible. Please contact your local ODFW office for verification.



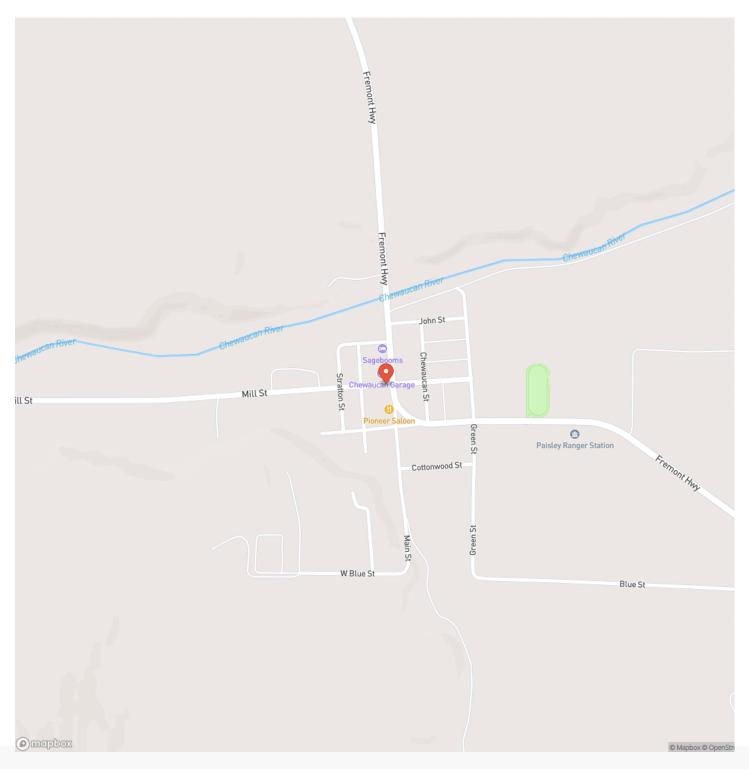
#### Sycan Marsh Recreational Property Paisley, OR / Lake County





### **MORE INFO ONLINE:**

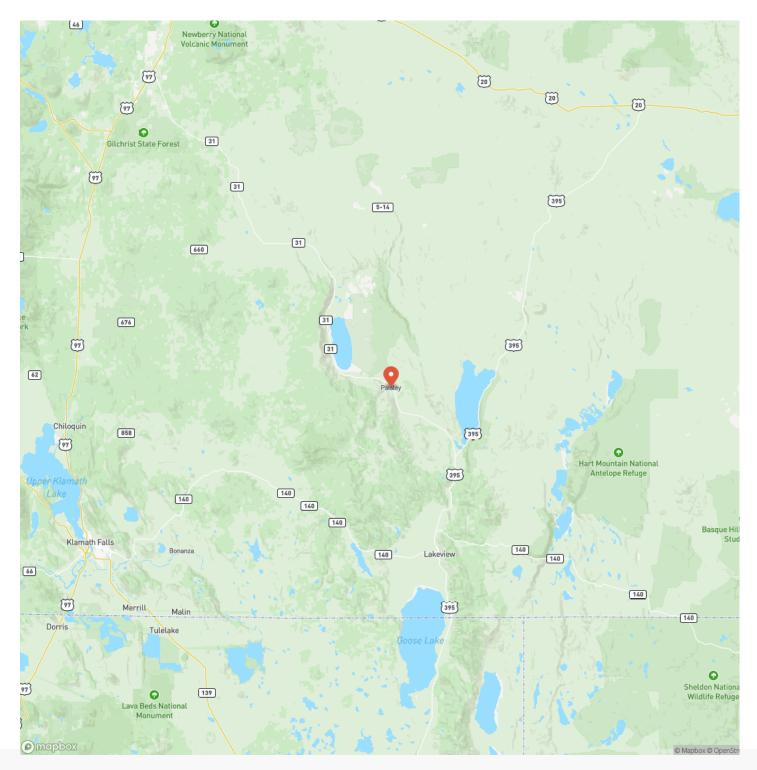




## **MORE INFO ONLINE:**



## **Locator Map**





#### **MORE INFO ONLINE:**

# Satellite Map





## **MORE INFO ONLINE:**

#### LISTING REPRESENTATIVE For more information contact:



## <u>NOTES</u>

**Representative** Rick Jensen

**Mobile** (541) 520-1856

**Email** rickjensen@landandwildlife.com

Address 84405 Thomas Judson Road

**City / State / Zip** Eugene, OR 97402






<u>NOTES</u>

#### **DISCLAIMERS**

Information in this brochure is provided solely for information purposes and does not constitute an offer to sell or advertise real estate outside the states in which broker or agent licensed. The information presented has been obtained from sources deemed to be reliable, but is not guaranteed or warranted by the agent, broker, or the sellers of these properties. This offering is subject to errors, omissions, prior sale, price change, correction or withdrawal from the market without notice. All references to age, square footage, income, expenses, acreage, carrying capacity, and land classification, etc. are approximate. Prospective buyers are chargeable with and expected to conduct their own independent investigation of the information and the property and to rely only on those results. Sellers reserve the right to accept or reject any and all offers without liability to any buyer or cooperating broker.

Maps are provided for illustration purposes only, the accuracy is not warranted. Parcels on interactive maps are not adjusted to match aerial backgrounds. This information is for reference purposes only and is not a legal document. Data maps contain errors. The seller and seller's agent are making known to all potential buyers that there may be variations between the location of the existing fence lines and the legal description of the deeded property. Seller and seller's agent make no warranties with regard to the location of the fence lines in relationship to the deeded property lines, nor does the Seller make any warranties or representations with regard to the specific acreage contained within the fenced property lines. Seller is selling the property in an "as is" condition, which includes the location of the fences as they exist. Boundaries shown on the accompanying maps are approximate, based on county parcel data. The maps are not to scale. The accuracy of the maps is not guaranteed. Prospective buyers are encouraged to verify fence lines, deeded property lines and acreages using a licensed surveyor at their own expense.



Land and Wildlife LLC Serving Oregon, Washington, and Idaho Medford, OR 97504 (866) 559-3478 https://www.landleader.com/brokerage/land-and-wildlife-llc

