GGA Cuyama Ranch 8001 Hwy 166 Santa Maria, CA 93454

\$4,500,000 3,065± Acres Santa Barbara County









SUMMARY

Address

8001 Hwy 166

City, State Zip

Santa Maria, CA 93454

County

Santa Barbara County

Турє

Ranches, Farms, Single Family, Horse Property

Latitude / Longitude

35.037201 / -119.924623

Dwelling Square Feet

2400

Bedrooms / Bathrooms

4/3

Acreage

3,065

Price


\$4,500,000

Property Website

https://www.landleader.com/property/gga-cuyama-ranch-santa-barbara-california/56001









PROPERTY DESCRIPTION

The GGA Cuyama Ranch, a historic property dating back to the original Rancho de Cuyama No. 1 established in 1843, stands as a significant part of California's heritage. Formally known as North Fork Land and Cattle and spanning 3,065± acres across San Luis Obispo and Santa Barbara counties, this working cattle ranch boasts essential infrastructure including a renovated main house, manager's residence, hay barn, shop and storage facilities, and a 4-stall horse barn. It features fully equipped working corrals, a roping arena, and scenic landscapes amidst the lush fertility of the Cuyama Valley. The property benefits from its location, offering tranquil seclusion while remaining conveniently accessible via nearby highways and airports and the renown Buckhorn Resort. With its rich history, ample water supply with two wells, and notable improvements, the GGA Cuyama Ranch presents a unique opportunity for recreation, ranching and agricultural pursuits.

Property Highlights:

- Historic property dating back to 1843
- Spans 3,065± acres across San Luis Obispo and Santa Barbara counties
- Renovated main house, manager's residence, hay barn, shop, and storage facilities
- 4-stall horse barn with tack room and medicine
- Fully equipped working corrals and roping arena
- Scenic landscapes in the lush fertility of Cuyama Valley
- Tranquil seclusion yet conveniently accessible via nearby highways and airports
- Ample water supply with two wells
- Ideal for recreation, ranching, and agricultural pursuits









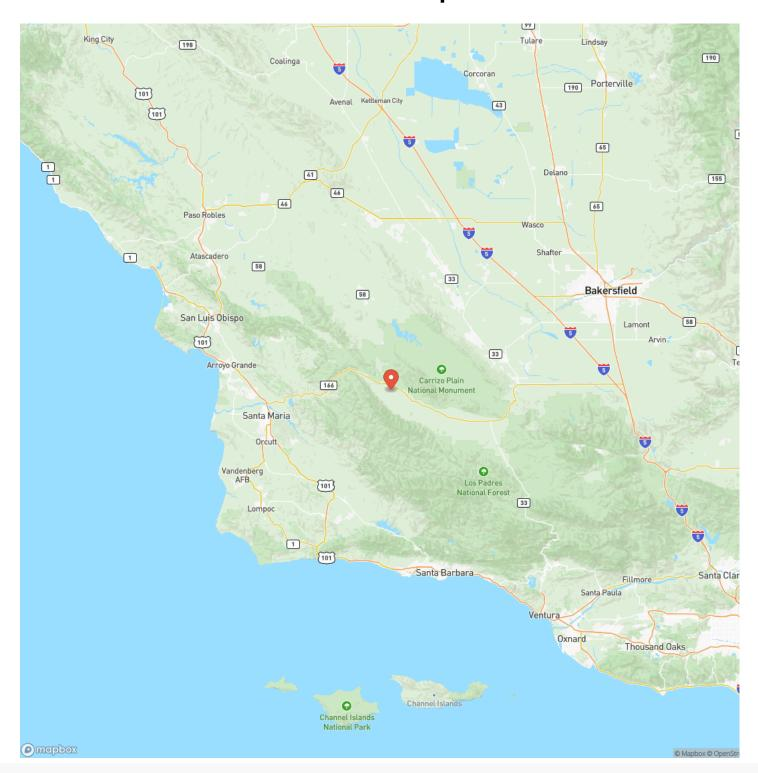
Locator Map





MORE INFO ONLINE:

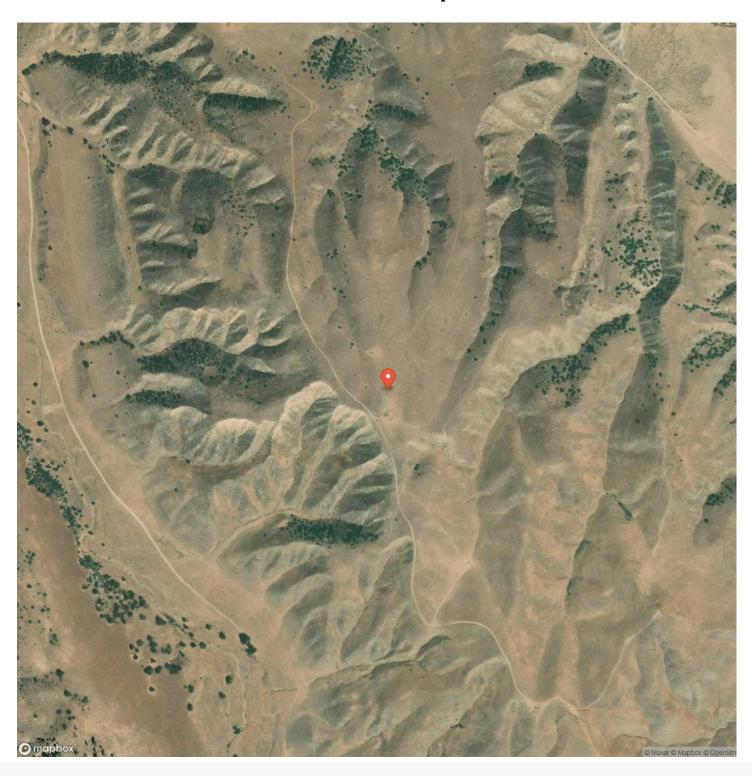
Locator Map





MORE INFO ONLINE:

Satellite Map





LISTING REPRESENTATIVE For more information contact:



NOTES

Representative

Nita Vail

Mobile

(916) 761-5604

Email

nita@nitavail.com

Address

City / State / Zip

Vacaville, CA 95688



<u>NOTES</u>	



DISCLAIMERS

Information in this brochure is provided solely for information purposes and does not constitute an offer to sell or advertise real estate outside the states in which broker or agent licensed. The information presented has been obtained from sources deemed to be reliable, but is not guaranteed or warranted by the agent, broker, or the sellers of these properties. This offering is subject to errors, omissions, prior sale, price change, correction or withdrawal from the market without notice. All references to age, square footage, income, expenses, acreage, carrying capacity, and land classification, etc. are approximate. Prospective buyers are chargeable with and expected to conduct their own independent investigation of the information and the property and to rely only on those results. Sellers reserve the right to accept or reject any and all offers without liability to any buyer or cooperating broker.

Maps are provided for illustration purposes only, the accuracy is not warranted. Parcels on interactive maps are not adjusted to match aerial backgrounds. This information is for reference purposes only and is not a legal document. Data maps contain errors. The seller and seller's agent are making known to all potential buyers that there may be variations between the location of the existing fence lines and the legal description of the deeded property. Seller and seller's agent make no warranties with regard to the location of the fence lines in relationship to the deeded property lines, nor does the Seller make any warranties or representations with regard to the specific acreage contained within the fenced property lines. Seller is selling the property in an "as is" condition, which includes the location of the fences as they exist. Boundaries shown on the accompanying maps are approximate, based on county parcel data. The maps are not to scale. The accuracy of the maps is not guaranteed. Prospective buyers are encouraged to verify fence lines, deeded property lines and acreages using a licensed surveyor at their own expense.



California Outdoor Properties, Inc Serving California Vacaville, CA 95688 (707) 455-4444 californiaoutdoorproperties.com

