Stone Coal Valley Ranch 0000 Stone Coal Canyon Road Canby, CA 96015 **\$1,310,500** 446± Acres Modoc County



MORE INFO ONLINE:



californiaoutdoorproperties.com

1

Stone Coal Valley Ranch Canby, CA / Modoc County

SUMMARY

Address 0000 Stone Coal Canyon Road

City, State Zip Canby, CA 96015

County

Modoc County

Туре

Undeveloped Land, Hunting Land, Recreational Land, Farms, Ranches

Latitude / Longitude

41.443412 / -120.870778

Acreage 446

Price

\$1,310,500

Property Website

https://www.landleader.com/property/stone-coal-valley-ranch-modoc-california/55592









PROPERTY DESCRIPTION

It's an awesome experience to watch water pour out of an artesian well into a small pond, then disappear back into the ground. This 446 +/- ranch has that and more. Year-round spring fed creek and bass pond, 150+/- farmable acres, tall stand of timber and beautiful setting. Several great homesites that overlook the meadow, forest and mountains. The dry land farm ground has grown alfalfa, grain and grass hay. Also used for cattle grazing. This ranch is ready for the new owner to continue developing. With power close by, a pump could be installed in the well. The field is a great size for a pivot or wheel lines. Or enjoy the same use as in the past. Fenced along the meadow and farm ground for grazing, the fencing does not follow the property line.

Property Highlights:

- Bordering Modoc National Forest on two sides, it's like having thousands of acres of recreation and hunting at your fingertips.
- Located in the X3A deer zone.
- Direct access off County Road 85.
- Surprise Valley Power runs along the well-maintained gravel road.
- With just a few neighbors living beyond the ranch, rush hour amounts to the occasional deer crossing the road.
- Located approximately 2 miles off State HWY 139, traveling East, Canby is about 9.5 miles and Alturas is 27 miles.
- Heading west, Adin will be the first town a little over 15 miles from the property.



Stone Coal Valley Ranch Canby, CA / Modoc County

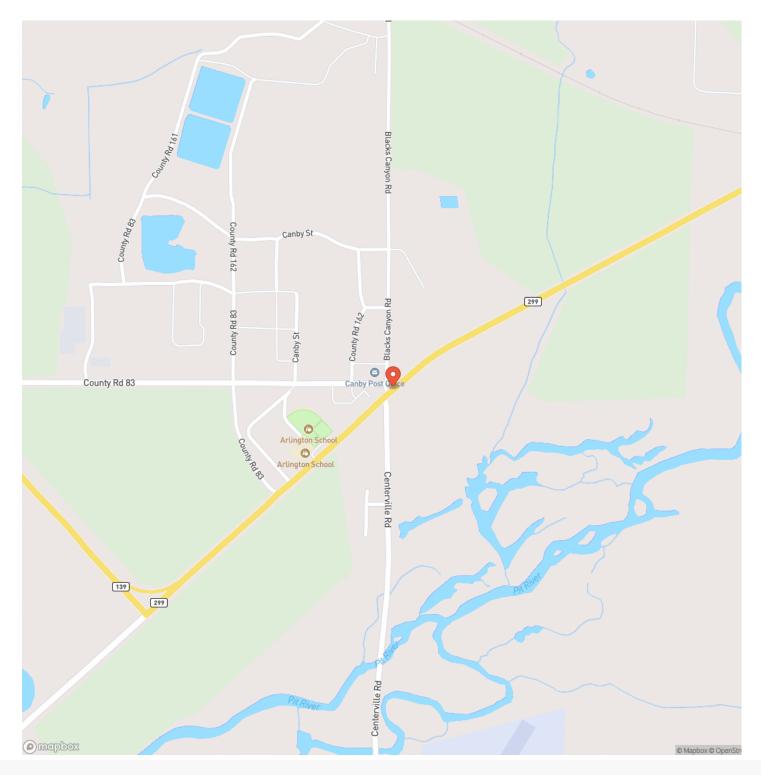






californiaoutdoorproperties.com

Locator Map

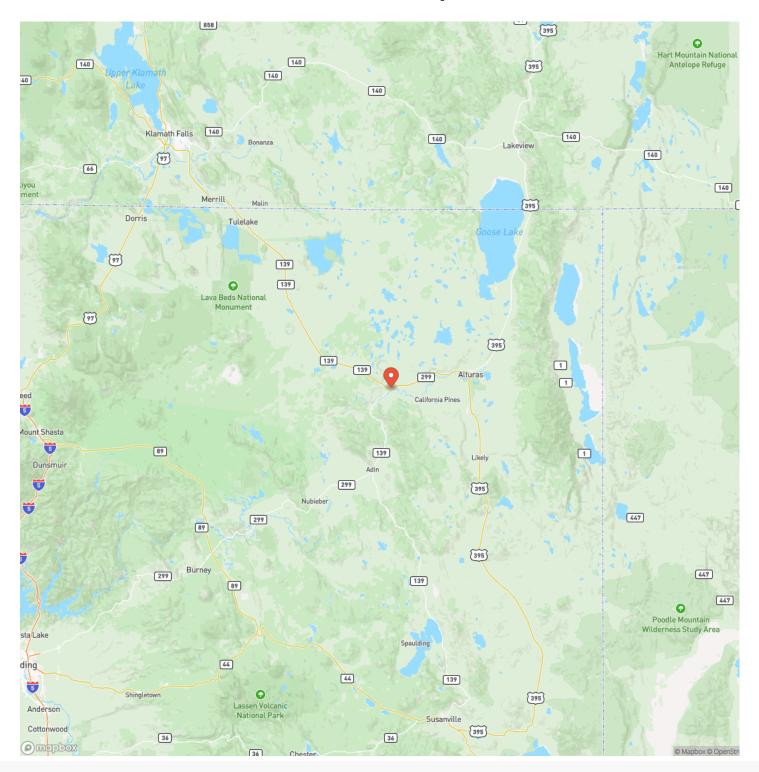


MORE INFO ONLINE:



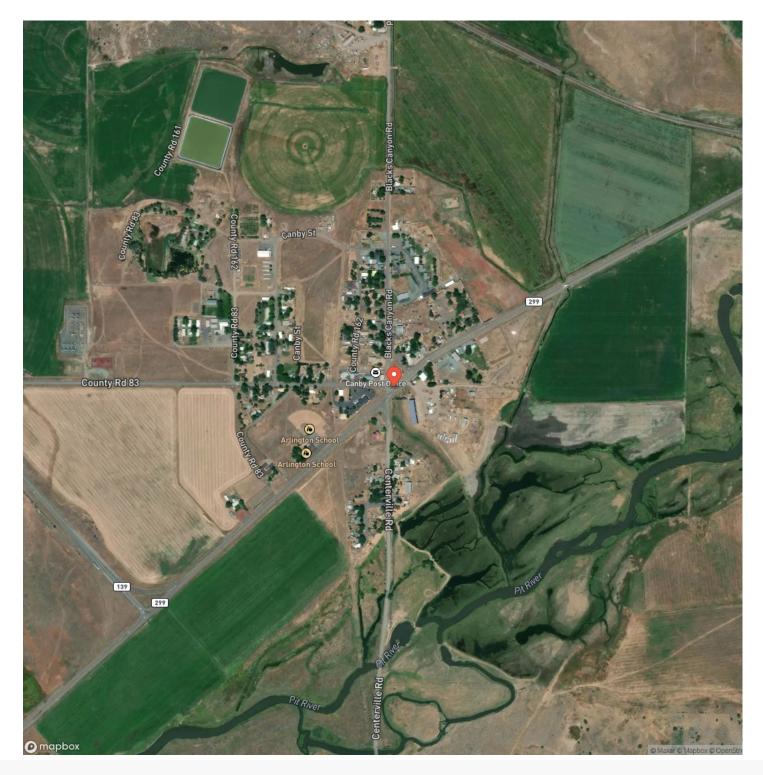
californiaoutdoorproperties.com

Locator Map





Satellite Map





MORE INFO ONLINE:

californiaoutdoorproperties.com

LISTING REPRESENTATIVE For more information contact:



Representative

Donna Utterback

Mobile (530) 336-6869

Email fallriverproperties@frontiernet.net

Address 43603 HWY 299

City / State / Zip Fall River Mills, CA 96028

<u>NOTES</u>



NOTES	



DISCLAIMERS

Information in this brochure is provided solely for information purposes and does not constitute an offer to sell or advertise real estate outside the states in which broker or agent licensed. The information presented has been obtained from sources deemed to be reliable, but is not guaranteed or warranted by the agent, broker, or the sellers of these properties. This offering is subject to errors, omissions, prior sale, price change, correction or withdrawal from the market without notice. All references to age, square footage, income, expenses, acreage, carrying capacity, and land classification, etc. are approximate. Prospective buyers are chargeable with and expected to conduct their own independent investigation of the information and the property and to rely only on those results. Sellers reserve the right to accept or reject any and all offers without liability to any buyer or cooperating broker.

Maps are provided for illustration purposes only, the accuracy is not warranted. Parcels on interactive maps are not adjusted to match aerial backgrounds. This information is for reference purposes only and is not a legal document. Data maps contain errors. The seller and seller's agent are making known to all potential buyers that there may be variations between the location of the existing fence lines and the legal description of the deeded property. Seller and seller's agent make no warranties with regard to the location of the fence lines in relationship to the deeded property lines, nor does the Seller make any warranties or representations with regard to the specific acreage contained within the fenced property lines. Seller is selling the property in an "as is" condition, which includes the location of the fences as they exist. Boundaries shown on the accompanying maps are approximate, based on county parcel data. The maps are not to scale. The accuracy of the maps is not guaranteed. Prospective buyers are encouraged to verify fence lines, deeded property lines and acreages using a licensed surveyor at their own expense.



California Outdoor Properties, Inc Serving California Vacaville, CA 95688 (707) 455-4444 californiaoutdoorproperties.com

