Campbell Ranch 11903 Branscomb Road Branscomb, CA 95417

\$2,150,000 400± Acres Mendocino County









SUMMARY

Address

11903 Branscomb Road

City, State Zip

Branscomb, CA 95417

County

Mendocino County

Туре

Timberland, Ranches

Latitude / Longitude

39.653491 / -123.625572

Dwelling Square Feet

1800

Bedrooms / Bathrooms

3/2

Acreage

400

Price

\$2,150,000

Property Website

https://www.landleader.com/property/campbell-ranch-mendocino-california/55359









PROPERTY DESCRIPTION

In 1972 Jack & Adrienne Campbell bought their first 40-acre forested foothold in the Coastal Mountain Range west of the town of Laytonville with the idea of building a sustainable family compound. This was the period of the "Back to Landers" a movement took that inspired people to turn their backs on the chaos of modern civilization and instead revert to simpler times where you took care the land and the land took care of you. No one, however, would mistake the Campbells as washed-out hippies. The Campbell Family had roots in the area stretching back to the 1850's and a long history of working in the woods. After many years of personal sweat and toil and living in tents and tarps, the Campbells with their four kids in tow completed their homestead while simultaneously adding another 360 acres, parcel by parcel, until the Ranch grew to more than 400 total acres of some of Mendocino's most lush forest. There are currently 7 separate parcels

The Ranch sits at about 2000 feet elevation in the mountains between Laytonville and the coast. With the ocean only 12 miles due west and commanding a spot near the top of the mountain range, the Ranch sits in the epicenter of spectacular redwood production land - far enough east to get some warmth for growth but not too far where you don't also get the moisturizing effect of the Pacific. Understanding the unique environment of the land, the Campbells went about becoming the stewards of the same. Undergrowth was controlled, trees were limbed to promote uniform growth, firewood gathered only from dead trees and timber harvests limited to what sustainability dictated. The plan was for the next 100 years down the line and not instant gratification. This stewardship is evident in how the Campbell Ranch shows - like a manicured park. There is currently an estimated 2 million board feet (MBF) of timber split at 70% Douglas Fir and 30% Redwood and growing at around a rate of 3 % to 4 % per year compounded. A continuation of this responsible stewardship will guarantee the new owner and their Family a dependable and renewable source of income for many generations to come. There is also the possibility of banking to carbon credits from the forests.

The Ranch House is 1800 sq ft with 3 bedrooms, 2 baths though there is a need for updating the bones of the House are solid and of a quality of carpentry seldom seen today. There is covered veranda/deck around 3 sides of the House allowing for outdoor living. On one side of the House is a 2-car garage with adequate storage space for ranch equipment, while the other side has a glass enclosed green house for an early start to spring planting. A path through the woods takes you to a professional wood shop while further down the path and up the hill is a 2-stall barn. Water for the house comes from one of the many springs on the Ranch, while water for irrigation comes from a will.

Property Highlights:

- 400 acres consisting of 7 Separate Parcels
- Prime Timber Land with an estimated 2+ Million Board Feet split 70/30 Fir to Redwood
- Fast Growing Timber Belt
- 1800 Sq Ft Ranch House with 2 Car Covered Garage with electricity
- Glass enclosed Green House
- Professional Wood Shop
- 2 Stall Barn
- Multiple Springs and Well
- Creeks and Seasonal Creeks
- Wildlife










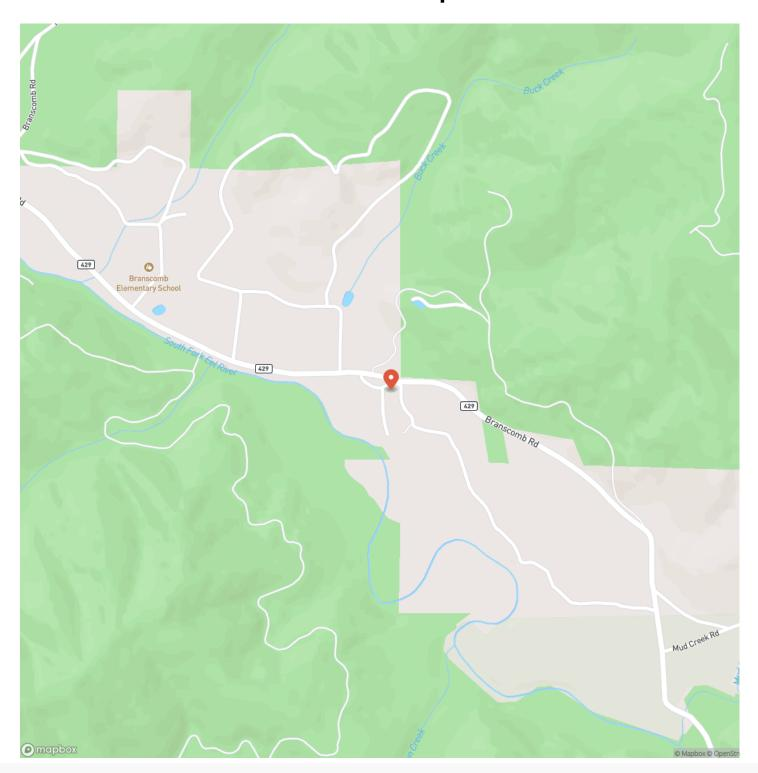






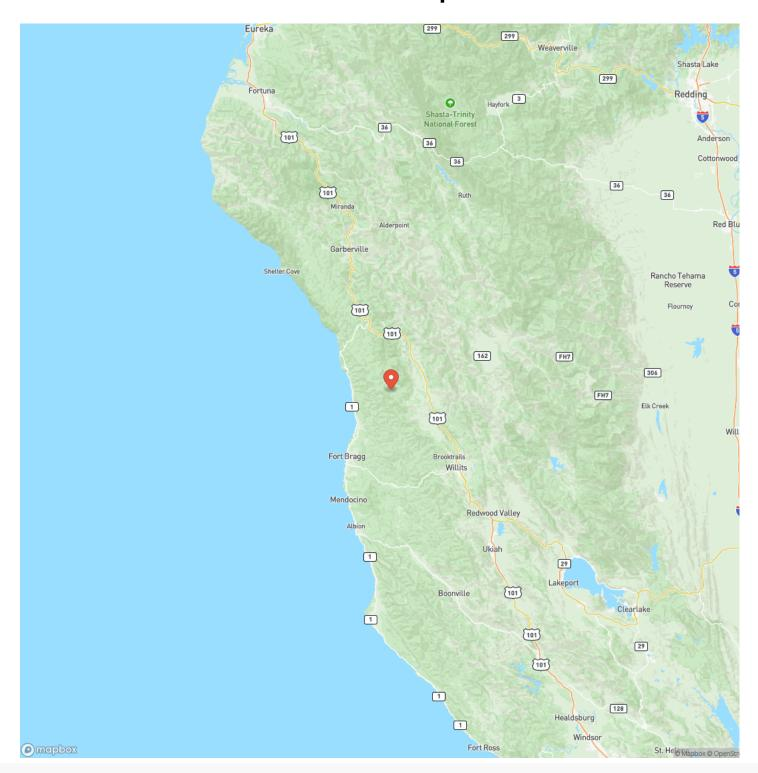


Locator Map





Locator Map





MORE INFO ONLINE:

Satellite Map





LISTING REPRESENTATIVE For more information contact:



NOTEC

Representative

Brian White

Mobile

(707) 953-3807

Emai

pacificagriculture@yahoo.com

Address

City / State / Zip

Vacaville, CA 95688

<u>NOTES</u>		



<u>NOTES</u>	



DISCLAIMERS

Information in this brochure is provided solely for information purposes and does not constitute an offer to sell or advertise real estate outside the states in which broker or agent licensed. The information presented has been obtained from sources deemed to be reliable, but is not guaranteed or warranted by the agent, broker, or the sellers of these properties. This offering is subject to errors, omissions, prior sale, price change, correction or withdrawal from the market without notice. All references to age, square footage, income, expenses, acreage, carrying capacity, and land classification, etc. are approximate. Prospective buyers are chargeable with and expected to conduct their own independent investigation of the information and the property and to rely only on those results. Sellers reserve the right to accept or reject any and all offers without liability to any buyer or cooperating broker.

Maps are provided for illustration purposes only, the accuracy is not warranted. Parcels on interactive maps are not adjusted to match aerial backgrounds. This information is for reference purposes only and is not a legal document. Data maps contain errors. The seller and seller's agent are making known to all potential buyers that there may be variations between the location of the existing fence lines and the legal description of the deeded property. Seller and seller's agent make no warranties with regard to the location of the fence lines in relationship to the deeded property lines, nor does the Seller make any warranties or representations with regard to the specific acreage contained within the fenced property lines. Seller is selling the property in an "as is" condition, which includes the location of the fences as they exist. Boundaries shown on the accompanying maps are approximate, based on county parcel data. The maps are not to scale. The accuracy of the maps is not guaranteed. Prospective buyers are encouraged to verify fence lines, deeded property lines and acreages using a licensed surveyor at their own expense.



California Outdoor Properties, Inc Serving California Vacaville, CA 95688 (707) 455-4444 californiaoutdoorproperties.com

