Elk Hill Farms 1800 S Obenchain Road Eagle Point, OR 97524 \$1,350,000 260± Acres Jackson County









MORE INFO ONLINE:

Elk Hill Farms Eagle Point, OR / Jackson County

SUMMARY

Address 1800 S Obenchain Road

City, State Zip Eagle Point, OR 97524

County Jackson County

Type Ranches

Latitude / Longitude 42.472164 / -122.676125

Taxes (Annually) 6591

Dwelling Square Feet 3287

Bedrooms / Bathrooms 3 / 3.5

Acreage 260

Price \$1,350,000

Property Website

https://www.landleader.com/property/elk-hill-farms-jacksonoregon/40705









MORE INFO ONLINE:

PROPERTY DESCRIPTION

Two hundred and sixty acres nestled in its own valley with nearly a 1/2 mile of Lick Creek frontage. The custom 3287 Sqft home was built with pride of ownership. At the end of the mile-long private driveway you pass through the barn as you approach this country home. The home features large, inviting rooms and a wine cellar with a rock ceiling inside. The home has an array of stonework, the cabinets and woodwork are handcrafted and stained glass windows are displayed in various rooms. The topography is diverse with oak savannas, meadows, multiple viewpoints and a variety of conifer trees. Since acquiring the property the owners have allowed the habitat to remain in its natural state and have cataloged 98 bird species on the property along with a variety of wildlife. The barn has an office, tack room and a bathroom. Additional amenities include covered parking with an attached tool shed, several outbuildings, an RV spot with full hook-ups and a backup generator.

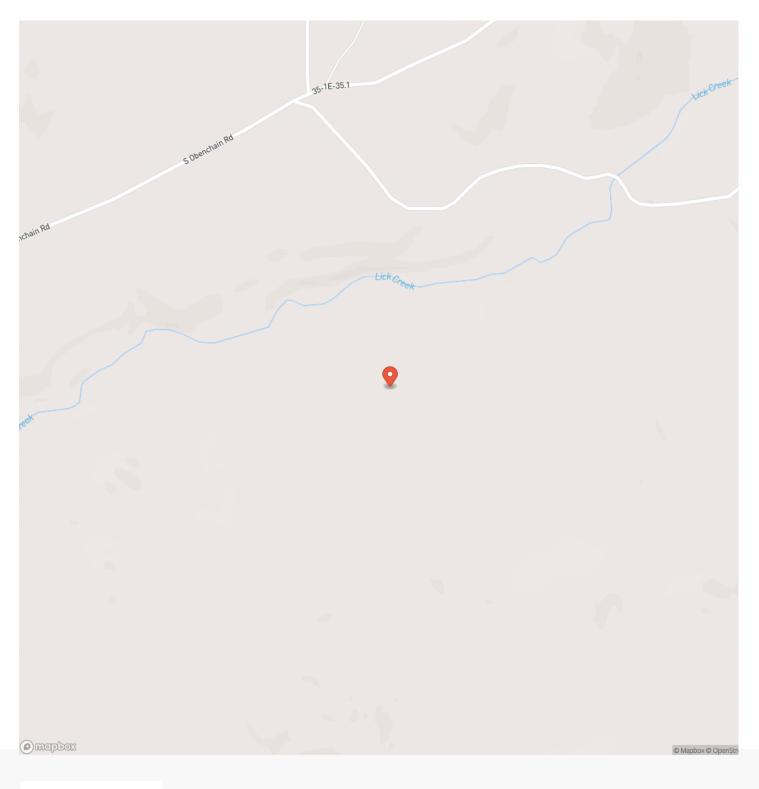






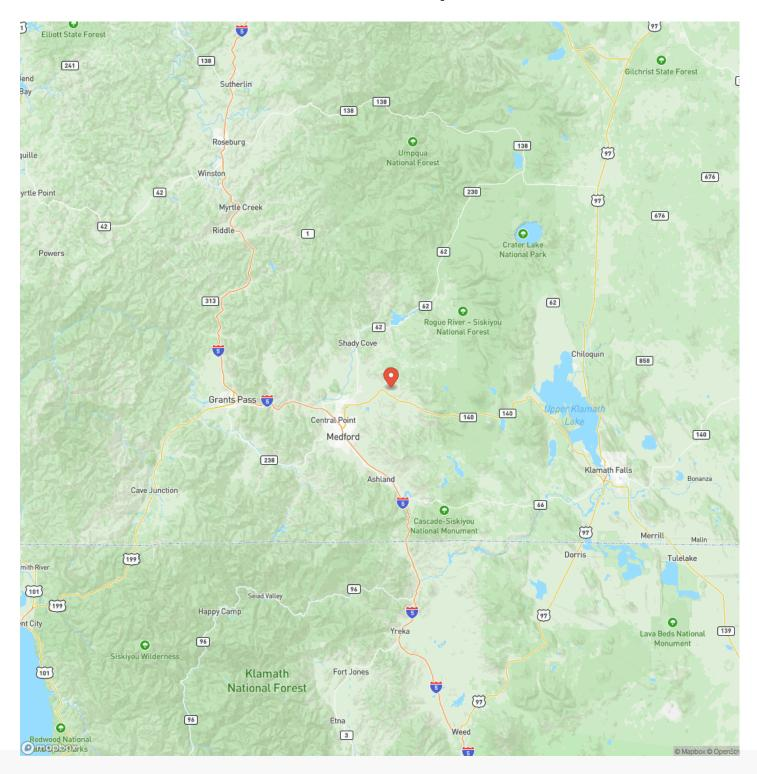
MORE INFO ONLINE:

Locator Map



LAND AND WILDLIFE.com.

https://www.landleader.com/brokerag and-wildlife-llc




Locator Map



MORE INFO ONLINE:

Satellite Map





MORE INFO ONLINE:

LISTING REPRESENTATIVE For more information contact:



Representative

Robert Freeman

Mobile (541) 840-8821

Email robert@homefarmranchgroup.com

Address 3811 Crater Lake Hwy, Suite B

City / State / Zip Medford, OR 97504

<u>NOTES</u>



| | |
|------|---|
| | |
| | |
| | |
| | |
| | |
| | |
| | |
| | |
| | |
| | _ |
| | _ |
| | |
| | |



<u>NOTES</u>

DISCLAIMERS

Information in this brochure is provided solely for information purposes and does not constitute an offer to sell or advertise real estate outside the states in which broker or agent licensed. The information presented has been obtained from sources deemed to be reliable, but is not guaranteed or warranted by the agent, broker, or the sellers of these properties. This offering is subject to errors, omissions, prior sale, price change, correction or withdrawal from the market without notice. All references to age, square footage, income, expenses, acreage, carrying capacity, and land classification, etc. are approximate. Prospective buyers are chargeable with and expected to conduct their own independent investigation of the information and the property and to rely only on those results. Sellers reserve the right to accept or reject any and all offers without liability to any buyer or cooperating broker.

Maps are provided for illustration purposes only, the accuracy is not warranted. Parcels on interactive maps are not adjusted to match aerial backgrounds. This information is for reference purposes only and is not a legal document. Data maps contain errors. The seller and seller's agent are making known to all potential buyers that there may be variations between the location of the existing fence lines and the legal description of the deeded property. Seller and seller's agent make no warranties with regard to the location of the fence lines in relationship to the deeded property lines, nor does the Seller make any warranties or representations with regard to the specific acreage contained within the fenced property lines. Seller is selling the property in an "as is" condition, which includes the location of the fences as they exist. Boundaries shown on the accompanying maps are approximate, based on county parcel data. The maps are not to scale. The accuracy of the maps is not guaranteed. Prospective buyers are encouraged to verify fence lines, deeded property lines and acreages using a licensed surveyor at their own expense.



MORE INFO ONLINE:

Land and Wildlife LLC Serving Oregon, Washington, and Idaho Medford, OR 97504 (866) 559-3478 https://www.landleader.com/brokerage/land-and-wildlife-llc

