Dority 75 892 Dority Dr Edwards, MO 65326 \$289,000 75± Acres Camden County









Dority 75

Edwards, MO / Camden County

SUMMARY

Address

892 Dority Dr

City, State Zip

Edwards, MO 65326

County

Camden County

Type

Hunting Land, Recreational Land

Latitude / Longitude

38.15451 / -93.04839

Taxes (Annually)

149

Dwelling Square Feet

1056

Bedrooms / Bathrooms

2/2

Acreage

75

Price

\$289,000

Property Website

https://livingthedreamland.com/property/dority-75-camdenmissouri/55034/









PROPERTY DESCRIPTION

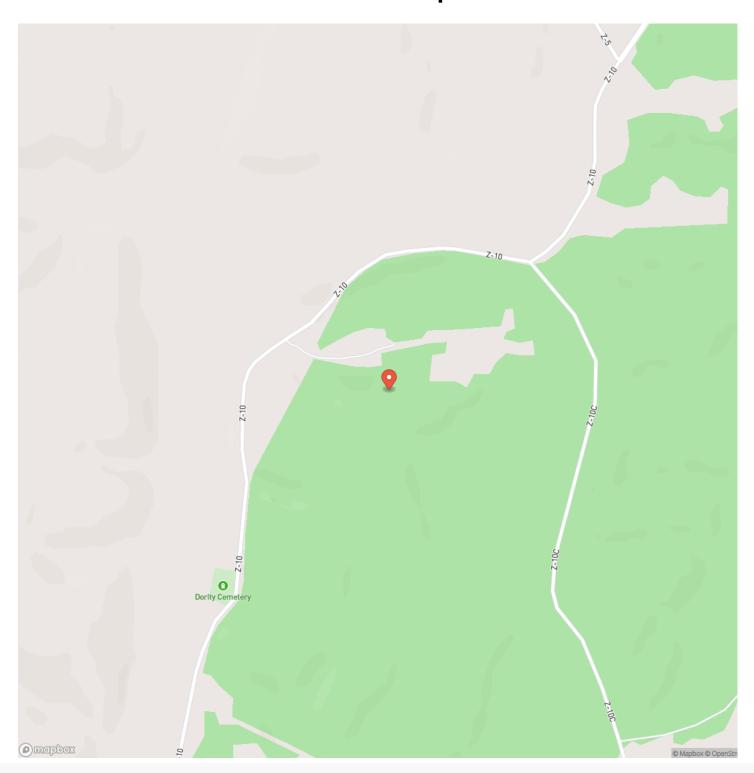
Ozark hardwood forests are known for their rich biodiversity and stunning landscapes, with towering trees, vibrant foliage, and diverse wildlife. This beautiful 75 acres of Ozark hardwoods adds an even deeper layer of natural beauty and potential for exploration. The outdoor activities like hiking, birdwatching, or simply immersing oneself in the tranquility of the forest are made simple. The seclusion, makes it feel like your own personal wilderness retreat. The abundant wildlife, mature timber, and a wet weather creek with rolling topography enhances the allure of this property. The presence of abundant wildlife adds a sense of harmony with nature, Mature timber not only adds to the natural beauty of the landscape but also offers potential for sustainable forestry practices or simply enjoying the shade and serenity provided by the towering trees. As for the 30X40 workshop, having a dedicated space for hobbies, DIY projects, or even small-scale woodworking makes life easy. It provides a place to unleash creativity and pursue hands-on activities while being surrounded by the tranquility of nature. Whether it's tinkering with tools, crafting, or simply having a space to work on personal projects, the workshop offers endless possibilities for leisure and productivity. Together, these features create a well-rounded retreat that combines the best of both worlds: the natural beauty of the Ozark hardwoods and the practical amenities for relaxation, adventure, and creative pursuits. The location just north of Climax Springs, within 2 miles of public boat access in Lake of the Ozarks, adds even more appeal to this riverside retreat. Being so close to Lake of the Ozarks provides easy access to one of the Midwest's premier recreational destinations. Whether it's boating, fishing, water sports, or simply lounging on the shores, the lake offers endless opportunities for fun and relaxation. The proximity to Climax Springs means you're not far from essential amenities like groceries, dining options, and other conveniences while still enjoying the seclusion and tranquility of your retreat. It strikes the perfect balance between accessibility and privacy, making it an ideal location for a weekend getaway or a permanent residence. Overall, this location offers the best of both worlds: the serenity of riverside living combined with the excitement and amenities of Lake of the Ozarks, ensuring that there's never a dull moment and always something new to discover.





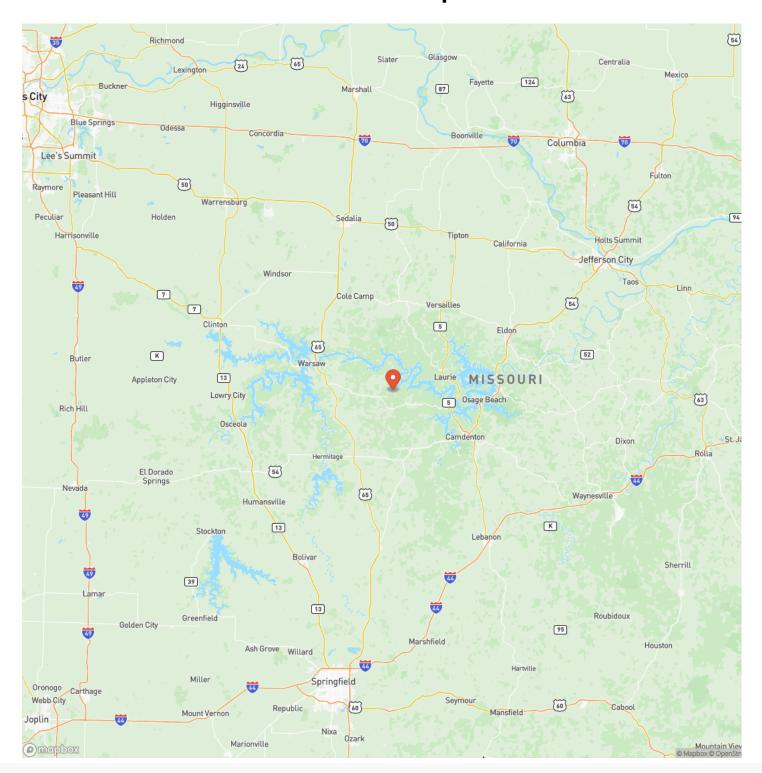


Locator Map



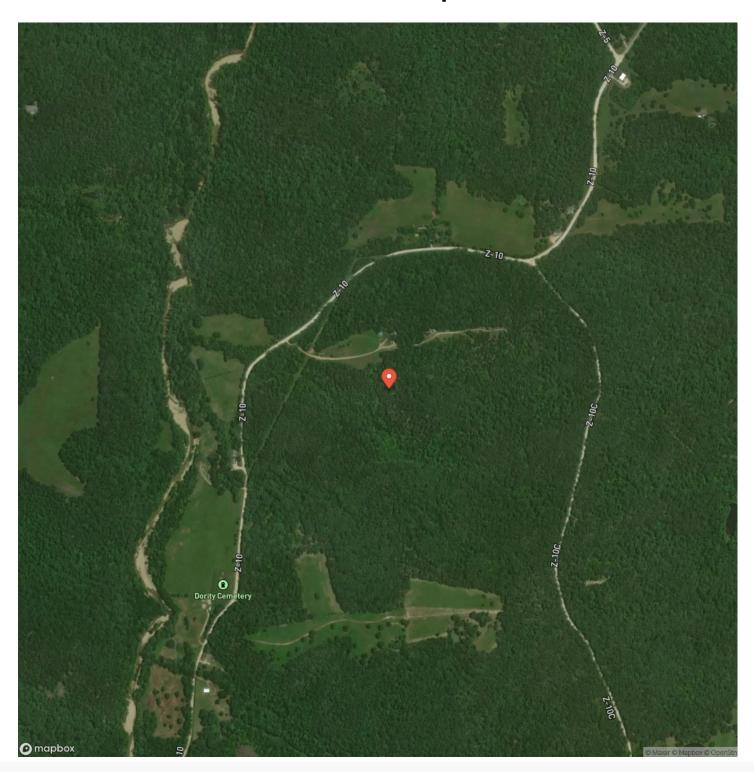


Locator Map





Satellite Map





Dority 75 Edwards, MO / Camden County

LISTING REPRESENTATIVE For more information contact:



Representative

Tyler Gerling

Mobile

(417) 429-5543

Emai

tyler@livingthedreamland.com

Address

515 S. Franklin St.

City / State / Zip

Cuba, MO 65453

<u>NOTES</u>		



NOTES	



DISCLAIMERS

Information in this brochure is provided solely for information purposes and does not constitute an offer to sell or advertise real estate outside the states in which broker or agent licensed. The information presented has been obtained from sources deemed to be reliable, but is not guaranteed or warranted by the agent, broker, or the sellers of these properties. This offering is subject to errors, omissions, prior sale, price change, correction or withdrawal from the market without notice. All references to age, square footage, income, expenses, acreage, carrying capacity, and land classification, etc. are approximate. Prospective buyers are chargeable with and expected to conduct their own independent investigation of the information and the property and to rely only on those results. Sellers reserve the right to accept or reject any and all offers without liability to any buyer or cooperating broker.

Maps are provided for illustration purposes only, the accuracy is not warranted. Parcels on interactive maps are not adjusted to match aerial backgrounds. This information is for reference purposes only and is not a legal document. Data maps contain errors. The seller and seller's agent are making known to all potential buyers that there may be variations between the location of the existing fence lines and the legal description of the deeded property. Seller and seller's agent make no warranties with regard to the location of the fence lines in relationship to the deeded property lines, nor does the Seller make any warranties or representations with regard to the specific acreage contained within the fenced property lines. Seller is selling the property in an "as is" condition, which includes the location of the fences as they exist. Boundaries shown on the accompanying maps are approximate, based on county parcel data. The maps are not to scale. The accuracy of the maps is not guaranteed. Prospective buyers are encouraged to verify fence lines, deeded property lines and acreages using a licensed surveyor at their own expense.



Living The Dream Outdoor Properties 6484 North Service Rd. Leasburg, MO 65535 (855) 289-3478 https://livingthedreamland.com/

