The Bell Ranch in Carmel Valley 39101 E Carmel Valley Road Carmel Valley, CA 93924

\$5,700,000 785± Acres Monterey County







MORE INFO ONLINE:

The Bell Ranch in Carmel Valley Carmel Valley, CA / Monterey County

<u>SUMMARY</u>

Address 39101 E Carmel Valley Road

City, State Zip Carmel Valley, CA 93924

County Monterey County

Type Farms, Ranches, Recreational Land

Latitude / Longitude 36.349733 / -121.531232

Acreage 785

Price \$5,700,000

Property Website

https://www.landleader.com/property/the-bell-ranch-in-carmel-valley-monterey-california/52116







PROPERTY DESCRIPTION

Awe inspiring views from the 785 +/- acre Bell Ranch in the desirable Carmel Valley. Homesite near creek and open field. 16 acres have been irrigated in the past. Would be great for a crop or irrigated pasture. Water storage tanks on hillside will make it possible for a gravity flow system. Room for expansion if the new owner desires. The owners now have a cattle operation. Running about 50 mother cows year-round. Check back for video coming soon.

Property Highlights:

- Pipe fence corrals, and squeeze chute are set up for the cattle operation.
- Water system is in place for several livestock water troughs strategically placed throughout the property.
- Fully fenced and cross fenced. Making this a smooth working ranch.
- There is a homesite with utilities overlooking the pasture or farm ground.
- There are several amazing homesites throughout the ranch, the fun will be exploring the property to determine where to drive the first stake.
- Plenty of water on the ranch to supply home or homes, and stock water.
- The hunting opportunities are exciting for the avid outdoorsman. Black Tail deer, wild boar, turkeys, dove, quail and wild pigeon.
- Finch Creek runs along the west boundary and crosses into ranch periodically. There are 5 parcels, which are in the Williamson Act.
- Just 28 miles inland from Carmel by the Sea and approximately 45 min drive to Monterey Regional Airport.

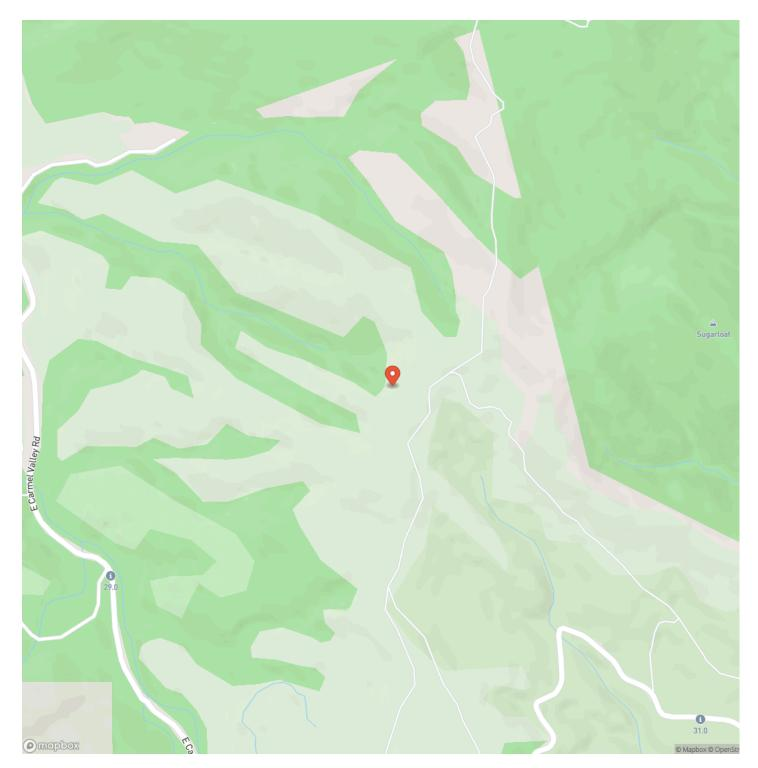
NOTE: The bordering ranch, Paloma Creek Vineyard Ranch, is also for sale. Consisting of 222 acres with a 7.5-acre vineyard, smaller cattle operation and hunting opportunities. Listed at \$2,600,000. Join the two together for a total of 1007 acres.







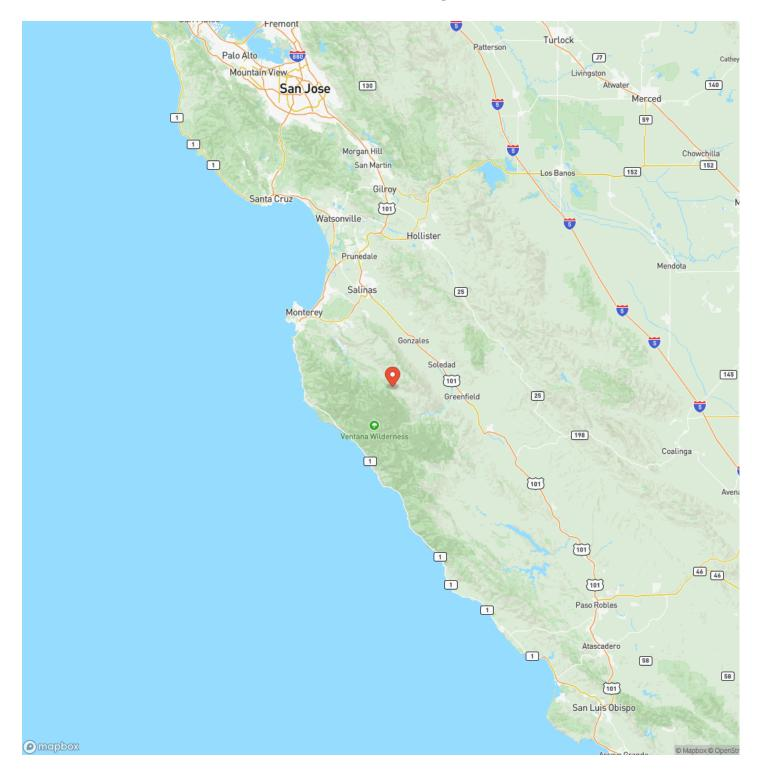
Locator Map





MORE INFO ONLINE:

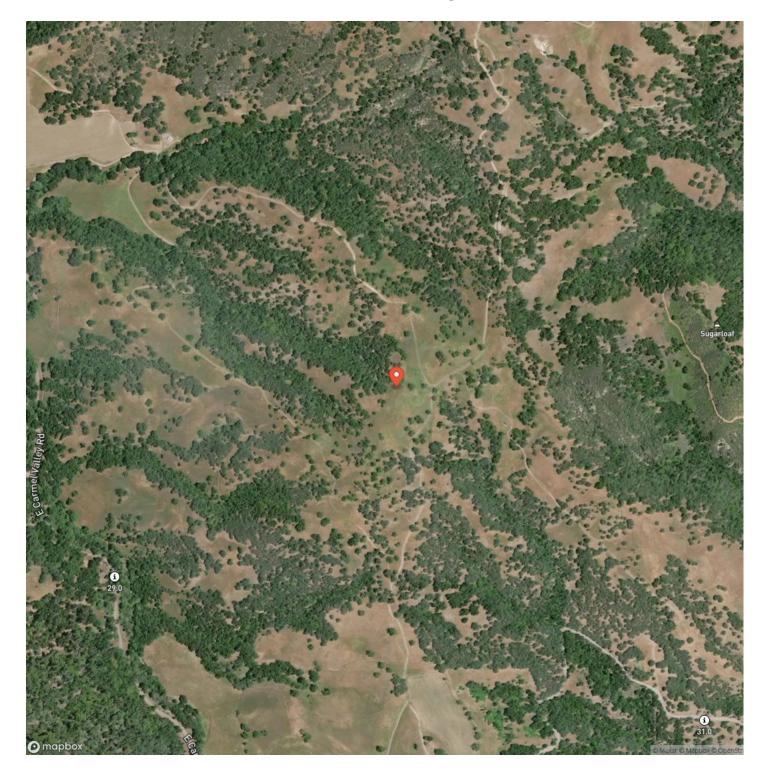
Locator Map





MORE INFO ONLINE:

Satellite Map





MORE INFO ONLINE:

LISTING REPRESENTATIVE For more information contact:



Representative

Donna Utterback

Mobile (530) 336-6869

Email fallriverproperties@frontiernet.net

Address 43603 HWY 299

City / State / Zip Fall River Mills, CA 96028

<u>NOTES</u>





DISCLAIMERS

Information in this brochure is provided solely for information purposes and does not constitute an offer to sell or advertise real estate outside the states in which broker or agent licensed. The information presented has been obtained from sources deemed to be reliable, but is not guaranteed or warranted by the agent, broker, or the sellers of these properties. This offering is subject to errors, omissions, prior sale, price change, correction or withdrawal from the market without notice. All references to age, square footage, income, expenses, acreage, carrying capacity, and land classification, etc. are approximate. Prospective buyers are chargeable with and expected to conduct their own independent investigation of the information and the property and to rely only on those results. Sellers reserve the right to accept or reject any and all offers without liability to any buyer or cooperating broker.

Maps are provided for illustration purposes only, the accuracy is not warranted. Parcels on interactive maps are not adjusted to match aerial backgrounds. This information is for reference purposes only and is not a legal document. Data maps contain errors. The seller and seller's agent are making known to all potential buyers that there may be variations between the location of the existing fence lines and the legal description of the deeded property. Seller and seller's agent make no warranties with regard to the location of the fence lines in relationship to the deeded property lines, nor does the Seller make any warranties or representations with regard to the specific acreage contained within the fenced property lines. Seller is selling the property in an "as is" condition, which includes the location of the fences as they exist. Boundaries shown on the accompanying maps are approximate, based on county parcel data. The maps are not to scale. The accuracy of the maps is not guaranteed. Prospective buyers are encouraged to verify fence lines, deeded property lines and acreages using a licensed surveyor at their own expense.



California Outdoor Properties, Inc Serving California Vacaville, CA 95688 (707) 455-4444 californiaoutdoorproperties.com

