30 Acres of Summer Lake Paradise Hwy 31 Summer Lake, OR 97640

\$165,000 29.300± Acres Lake County









SUMMARY

Address

Hwy 31

City, State Zip

Summer Lake, OR 97640

County

Lake County

Турє

Hunting Land, Recreational Land, Undeveloped Land, Lot

Latitude / Longitude

42.807375 / -120.794975

Taxes (Annually)

662

Acreage

29.300

Price

\$165,000

Property Website

https://www.landleader.com/property/30-acres-of-summer-lake-paradise-lake-oregon/51831









PROPERTY DESCRIPTION

Welcome to paradise in Summer Lake, Oregon. Renowned for its beauty, bird watching, hunting, fishing and other outstanding recreational opportunities Summer Lake has something for everybody. This beautiful 30 acres sits just below the Fremont National Forest, with breathtaking views of Winter Rim and Summer Lake. This lot is potentially buildable with a conditional use permit, buyer to perform due diligence.

The **Summer Lake Wildlife Area**, just 10 miles to the north, is home to some of the best **bird watching** and **waterfowl hunting** in the state. It is open to hunting of ducks, geese, quail, pheasant and dove from September through January. On this property and adjoining forestland, there is excellent deer and bear hunting within walking distance of the back door in Silver Lake Unit, and there are abundant coveys of quail. Antelope are more abundant to the east of Highway 31 in the Wagontire Unit.

If you're more interested in **bird watching**, the spring and fall brings spectacular migrations of waterfowl and shorebirds. Tundra and trumpeter swans, avocets, willet, snowy plover, sandhill cranes - just to name a few. This is also a mecca for birds of prey including golden and bald eagles, owls, hawks and falcons. The variety and beauty of bird watching at Summer Lake is unmatched.


There is excellent trout **fishing** within a 15 minute drive in Ana Reservoir, Ana River and the Chewaucan River near Paisley (flyfishing for wild native trout). There are also several high mountain lakes on Winter Rim that have great fishing.

If **ATV** and off-road riding is your style, there are numerous designated OHV areas including the Crane Mountain OHV, High Desert MX, Christmas Valley San Dunes and snowmobile trails accessing Winter Rim.

For **rest and relaxation**, roughly 10 miles to the south is Summer Lake Hot Springs. This 100-year old attraction has both rock-walled hot spring tubs and a larger indoor pool. The hot springs are open year round, 24 hours a day. Another popular stop is the Cowboy Dinner Tree Restaurant near the town of Silver Lake. Known for great steaks, generous portions, make sure you have reservations and come ready to eat!

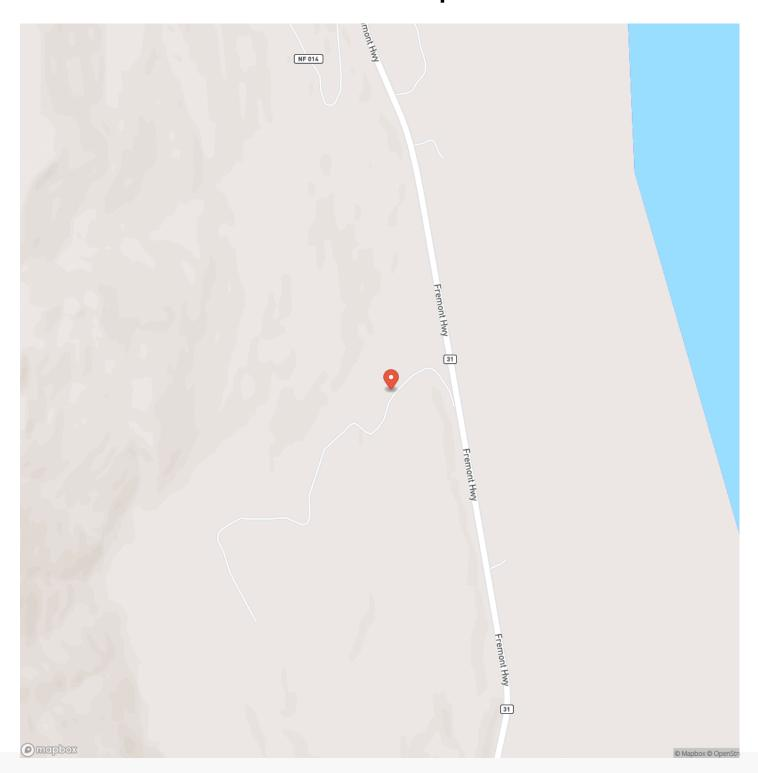
Summer Lake is a beautiful destination with an abundance of diverse recreational opportunities. Whether you are in the market for a place to possibly build a home, a spot to park your RV and toys to recreate or just a beautiful place with breathtaking views to get away from it all, you cannot go wrong with this property. Come see for yourself and experience first-hand the outstanding 360-degree views, seclusion, abundance of wildlife and peacefulness that this property offers. If a slice of heaven is what you are looking for, look no farther than this piece of paradise in Summer Lake.





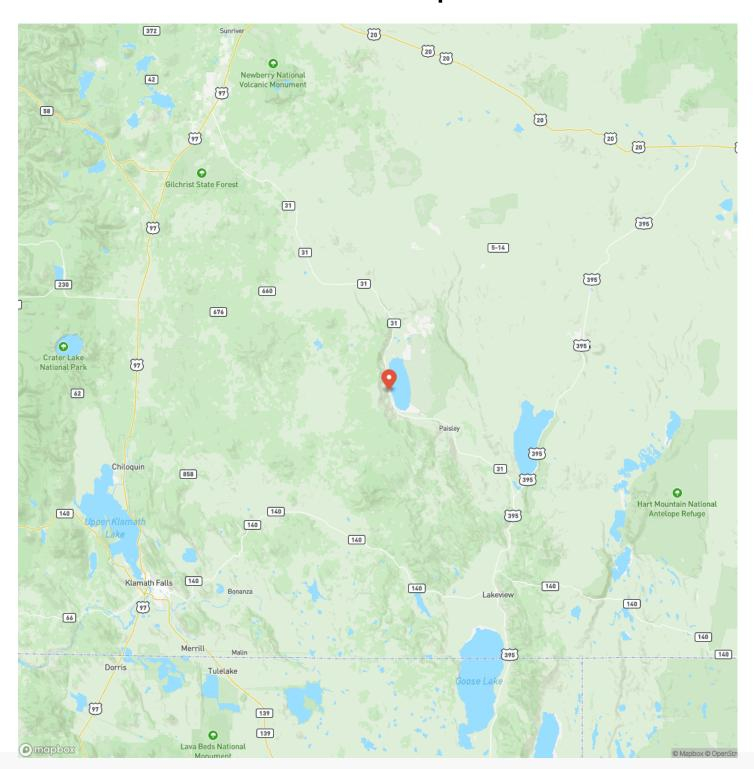


Locator Map






Locator Map





Satellite Map





LISTING REPRESENTATIVE For more information contact:



Representative

Jenny Hitner

Mobile

(541) 260-8703

Emai

jenny@landandwildlife.com

Address

City / State / Zip

Monroe, OR 97456

NOTES			



NOTES	



DISCLAIMERS

Information in this brochure is provided solely for information purposes and does not constitute an offer to sell or advertise real estate outside the states in which broker or agent licensed. The information presented has been obtained from sources deemed to be reliable, but is not guaranteed or warranted by the agent, broker, or the sellers of these properties. This offering is subject to errors, omissions, prior sale, price change, correction or withdrawal from the market without notice. All references to age, square footage, income, expenses, acreage, carrying capacity, and land classification, etc. are approximate. Prospective buyers are chargeable with and expected to conduct their own independent investigation of the information and the property and to rely only on those results. Sellers reserve the right to accept or reject any and all offers without liability to any buyer or cooperating broker.

Maps are provided for illustration purposes only, the accuracy is not warranted. Parcels on interactive maps are not adjusted to match aerial backgrounds. This information is for reference purposes only and is not a legal document. Data maps contain errors. The seller and seller's agent are making known to all potential buyers that there may be variations between the location of the existing fence lines and the legal description of the deeded property. Seller and seller's agent make no warranties with regard to the location of the fence lines in relationship to the deeded property lines, nor does the Seller make any warranties or representations with regard to the specific acreage contained within the fenced property lines. Seller is selling the property in an "as is" condition, which includes the location of the fences as they exist. Boundaries shown on the accompanying maps are approximate, based on county parcel data. The maps are not to scale. The accuracy of the maps is not guaranteed. Prospective buyers are encouraged to verify fence lines, deeded property lines and acreages using a licensed surveyor at their own expense.



Land and Wildlife LLC
Serving Oregon, Washington, and Idaho
Medford, OR 97504
(866) 559-3478
https://www.landleader.com/brokerage/land-and-wildlife-llc

