Laguna Creek 18 Acre View Lot 3455 Laguna Creek Trail Vacaville, CA 95688

**\$665,000** 18.380± Acres Solano County









# Laguna Creek 18 Acre View Lot Vacaville, CA / Solano County

### **SUMMARY**

**Address** 

3455 Laguna Creek Trail

City, State Zip

Vacaville, CA 95688

County

Solano County

Type

Lot, Ranches

Latitude / Longitude

38.336296 / -122.041905

Acreage

18.380

Price

\$665,000

### **Property Website**

https://www.landleader.com/property/laguna-creek-18-acre-view-lot-solano-california/48593









# Laguna Creek 18 Acre View Lot Vacaville, CA / Solano County

### **PROPERTY DESCRIPTION**

Beautiful 18 + acre view homesite with well and septic in place. House burned down in 2020. Paved private driveway with gated entrance. Lagoon style swimming pool.

#### Property Highlights:

- 18 + Acre Secluded View Homesite
- House burned down in 2020
- Well and Septic for 3000+ sf home in place.
- Private paved road
- Lagoon Style swimming pool
- Partially fenced flat pasture
- Minutes to town
- Quiet secluded area
- Gated entrance



# Laguna Creek 18 Acre View Lot Vacaville, CA / Solano County







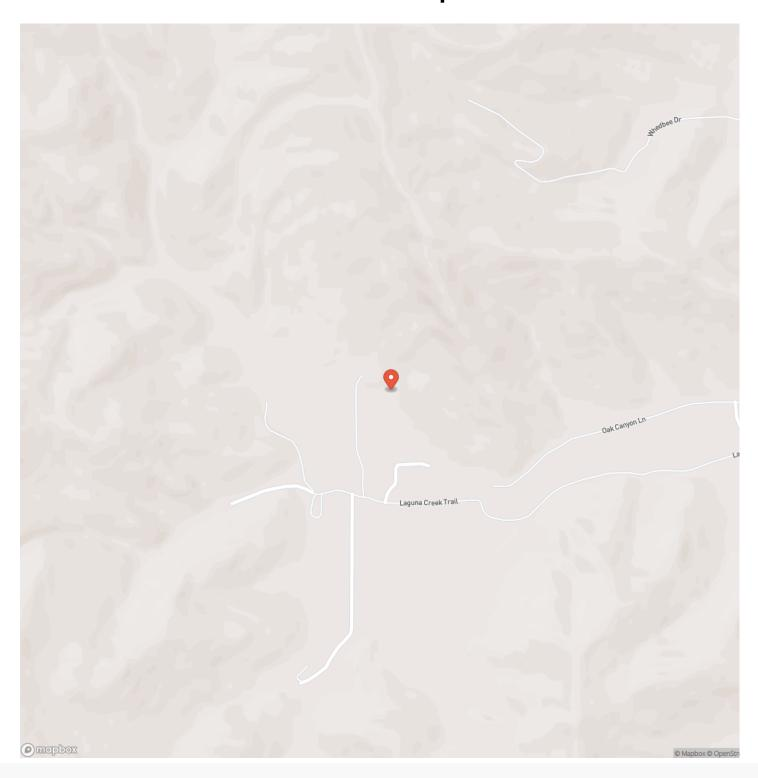






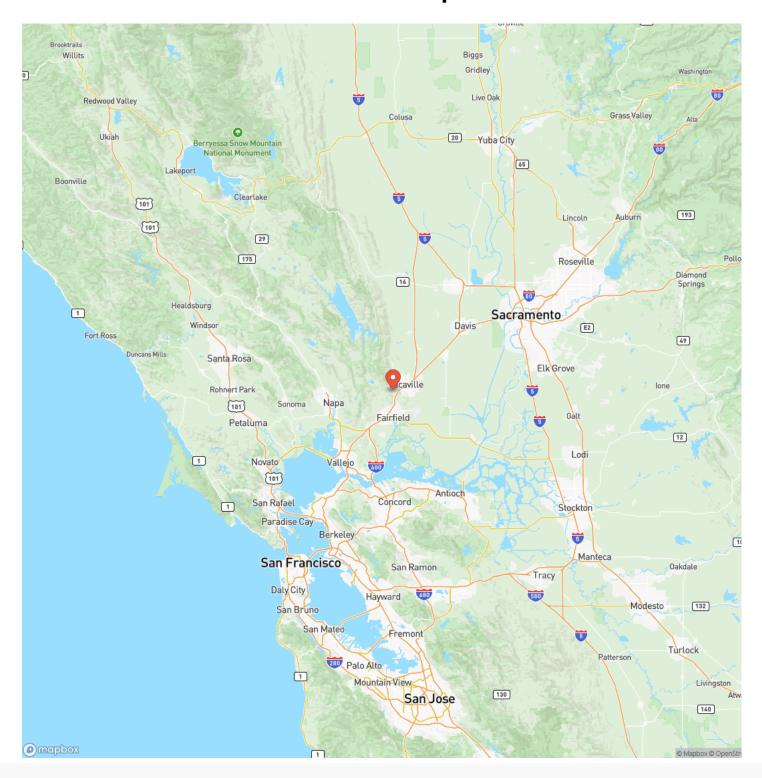


## **Locator Map**






## **Locator Map**





### **MORE INFO ONLINE:**

## **Satellite Map**





### Laguna Creek 18 Acre View Lot Vacaville, CA / Solano County

## LISTING REPRESENTATIVE For more information contact:



### Representative

Glenn Demuth

### Mobile

(707) 372-8103

#### **Email**

glenn@caoutdoorproperties.com

#### **Address**

4343 Peaceful Glen Road

## City / State / Zip

Vacaville, CA 95688

<u>NOTES</u>		



<u>NOTES</u>	



#### **DISCLAIMERS**

Information in this brochure is provided solely for information purposes and does not constitute an offer to sell or advertise real estate outside the states in which broker or agent licensed. The information presented has been obtained from sources deemed to be reliable, but is not guaranteed or warranted by the agent, broker, or the sellers of these properties. This offering is subject to errors, omissions, prior sale, price change, correction or withdrawal from the market without notice. All references to age, square footage, income, expenses, acreage, carrying capacity, and land classification, etc. are approximate. Prospective buyers are chargeable with and expected to conduct their own independent investigation of the information and the property and to rely only on those results. Sellers reserve the right to accept or reject any and all offers without liability to any buyer or cooperating broker.

Maps are provided for illustration purposes only, the accuracy is not warranted. Parcels on interactive maps are not adjusted to match aerial backgrounds. This information is for reference purposes only and is not a legal document. Data maps contain errors. The seller and seller's agent are making known to all potential buyers that there may be variations between the location of the existing fence lines and the legal description of the deeded property. Seller and seller's agent make no warranties with regard to the location of the fence lines in relationship to the deeded property lines, nor does the Seller make any warranties or representations with regard to the specific acreage contained within the fenced property lines. Seller is selling the property in an "as is" condition, which includes the location of the fences as they exist. Boundaries shown on the accompanying maps are approximate, based on county parcel data. The maps are not to scale. The accuracy of the maps is not guaranteed. Prospective buyers are encouraged to verify fence lines, deeded property lines and acreages using a licensed surveyor at their own expense.



California Outdoor Properties, Inc Serving California Vacaville, CA 95688 (707) 455-4444 californiaoutdoorproperties.com

