Columbia River & Orchard Views Custom Home 4261 W. Fir Rd. Pasco, WA 99301 \$799,999 2.370± Acres Franklin County









SUMMARY

Address

4261 W. Fir Rd.

City, State Zip

Pasco, WA 99301

County

Franklin County

Type

Residential Property

Latitude / Longitude

46.440004 / -119.231905

Dwelling Square Feet

3875

Bedrooms / Bathrooms

4/3

Acreage

2.370

Price

\$799,999

Property Website

https://www.landleader.com/property/columbia-river-orchard-views-custom-home-franklin-washington/48028









PROPERTY DESCRIPTION

4261 W. Fir Road Pasco, WA 99301

Franklin County, WA

A Rare Find! Price Adjustment by \$250,000!** ****Updated Short Plat is 2.37 Acres ***

Discover this exquisite raised rambler featuring a daylight walk-out basement, an ideal home for anyone seeking spacious and flexible living arrangements. With two full kitchens, this property is perfectly suited for multi-generational living.

Breathtaking views of the canyon and vineyards create a picturesque backdrop for this custom-built residence. The meticulously maintained landscaping enhances the beauty of the home, making it a true outdoor oasis.

Inside, you'll find an office on the main level, generous living spaces on both floors, and outdoor entertaining options including a covered patio and an expansive open deck that wraps around the sunset side of the home. Enjoy cozy evenings by one of the two woodburning stoves, and transform the enclosed sunroom into the ultimate entertainment space.

No detail was overlooked in the construction of this dream home. The garage features tandem parking on one side and a separate space for a third vehicle, along with ample parking on the covered patio beneath the sunroom. A paver stone driveway and concrete walkways help keep the home clean and tidy.

Additionally, there is available space to the south and east of the property once the short plat is finalized. The well is shared with a nearby farm, and a "Shared Well Agreement" will accompany the purchase.

Don't miss the opportunity to make this remarkable property yours!









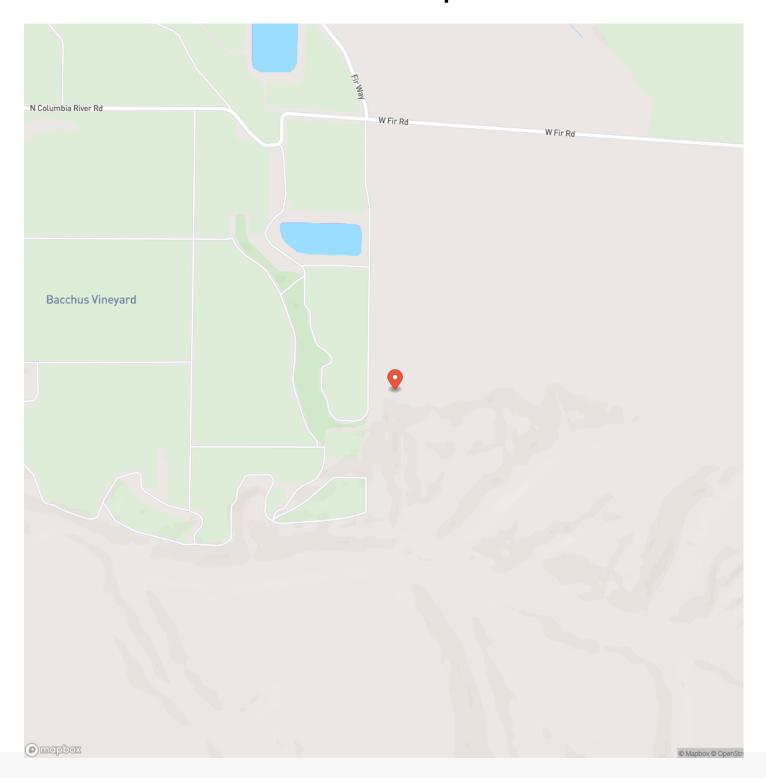






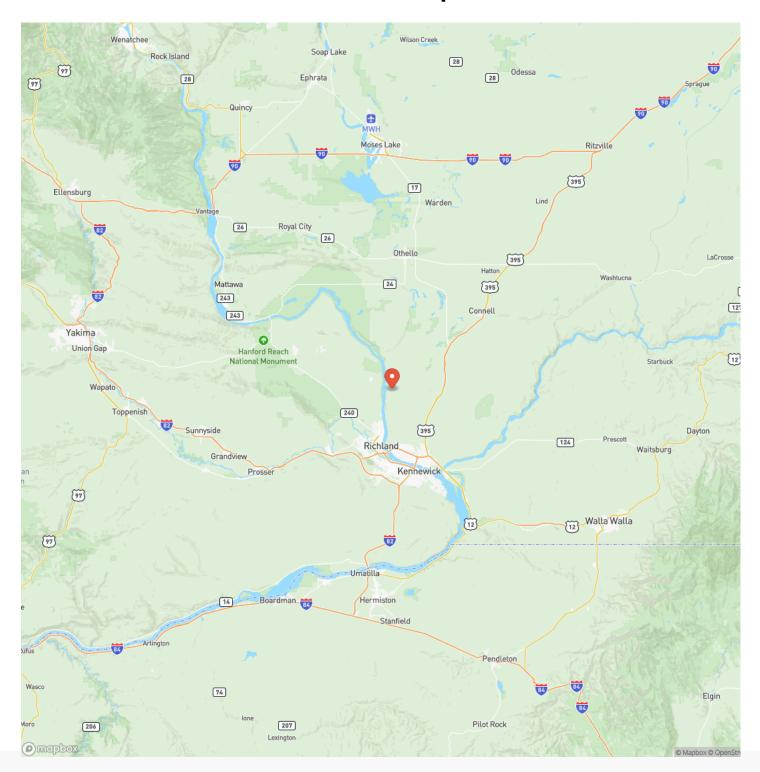


Locator Map



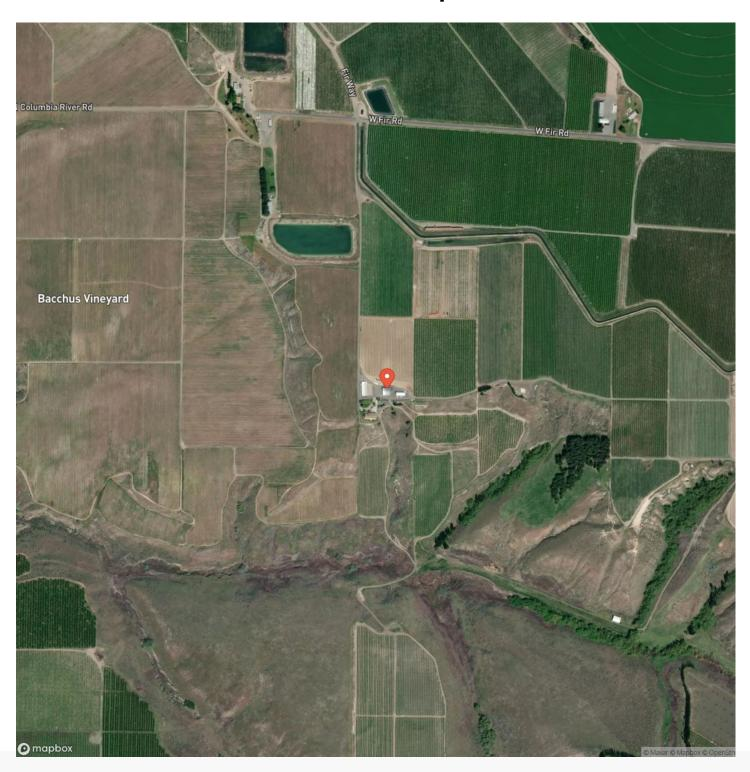


Locator Map





Satellite Map





LISTING REPRESENTATIVE For more information contact:



Representative

Rodney McConnell

Mobile

(509) 222-9720

Email

rodney@landandwildlife.com

Address

1816 N. 20th Ave.

City / State / Zip

Pasco, WA 99301

<u>NOTES</u>		



NOTES	



DISCLAIMERS

Information in this brochure is provided solely for information purposes and does not constitute an offer to sell or advertise real estate outside the states in which broker or agent licensed. The information presented has been obtained from sources deemed to be reliable, but is not guaranteed or warranted by the agent, broker, or the sellers of these properties. This offering is subject to errors, omissions, prior sale, price change, correction or withdrawal from the market without notice. All references to age, square footage, income, expenses, acreage, carrying capacity, and land classification, etc. are approximate. Prospective buyers are chargeable with and expected to conduct their own independent investigation of the information and the property and to rely only on those results. Sellers reserve the right to accept or reject any and all offers without liability to any buyer or cooperating broker.

Maps are provided for illustration purposes only, the accuracy is not warranted. Parcels on interactive maps are not adjusted to match aerial backgrounds. This information is for reference purposes only and is not a legal document. Data maps contain errors. The seller and seller's agent are making known to all potential buyers that there may be variations between the location of the existing fence lines and the legal description of the deeded property. Seller and seller's agent make no warranties with regard to the location of the fence lines in relationship to the deeded property lines, nor does the Seller make any warranties or representations with regard to the specific acreage contained within the fenced property lines. Seller is selling the property in an "as is" condition, which includes the location of the fences as they exist. Boundaries shown on the accompanying maps are approximate, based on county parcel data. The maps are not to scale. The accuracy of the maps is not guaranteed. Prospective buyers are encouraged to verify fence lines, deeded property lines and acreages using a licensed surveyor at their own expense.



Land and Wildlife LLC
Serving Oregon, Washington, and Idaho
Medford, OR 97504
(866) 559-3478
https://www.landleader.com/brokerage/land-and-wildlife-llc

