



Pike Paradise Middletown, MO / Pike County

SUMMARY

Address

Highway M

City, State Zip

Middletown, MO 63359

County

Pike County

Турє

Farms, Hunting Land, Recreational Land

Latitude / Longitude

39.1767 / -91.3527

Taxes (Annually)

359

Acreage

120

Price

\$890,000

Property Website

https://livingthedreamland.com/property/pike-paradise-pike-missouri/47940/









Pike Paradise Middletown, MO / Pike County

PROPERTY DESCRIPTION

This sprawling 120ac property boasts an impressive array of income-generating opportunities. With a blend of productive farm ground featuring flourishing soybeans, corn & hay as well as a wealth of timber this land offers a diverse & lucrative investment. With 30+ac of mature white oak, black oak, red oak & even walnut trees provides a picturesque haven for abundant wildlife including sizeable deer & turkey populations. ATV enthusiasts will enjoy the riding trails that weave through the terrain. The property's barn serves as a reliable shelter for equipment & tools. With many strategic pinch points & prime locations for deer bedding, this haven is a paradise for hunting enthusiasts. Additionally, the 30+ acres of lush pasture ground present the perfect canvas for cultivating food plots or engaging in hay production for supplemental income or livestock sustenance. All of this located within a convenient 1.5-hour drive from STL.









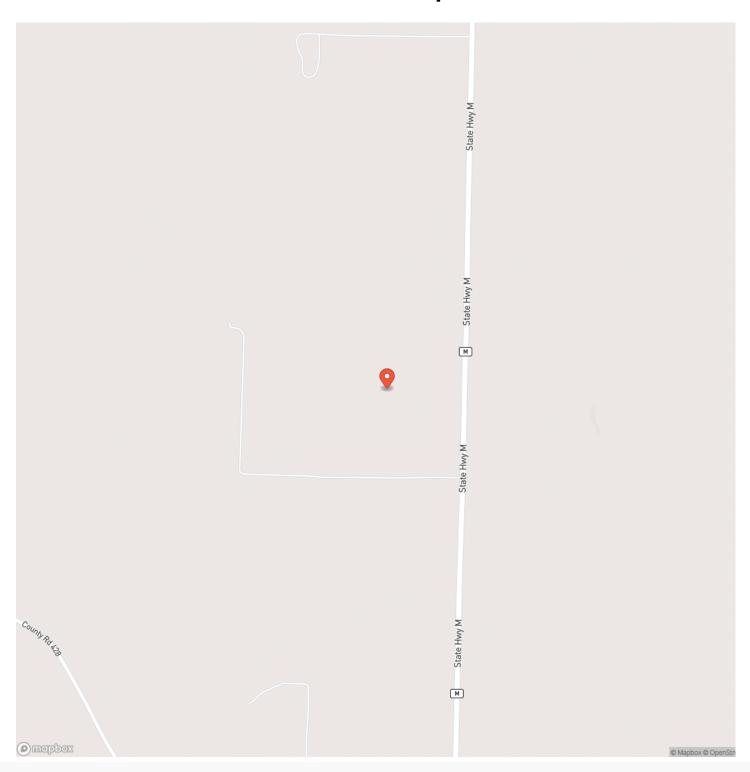






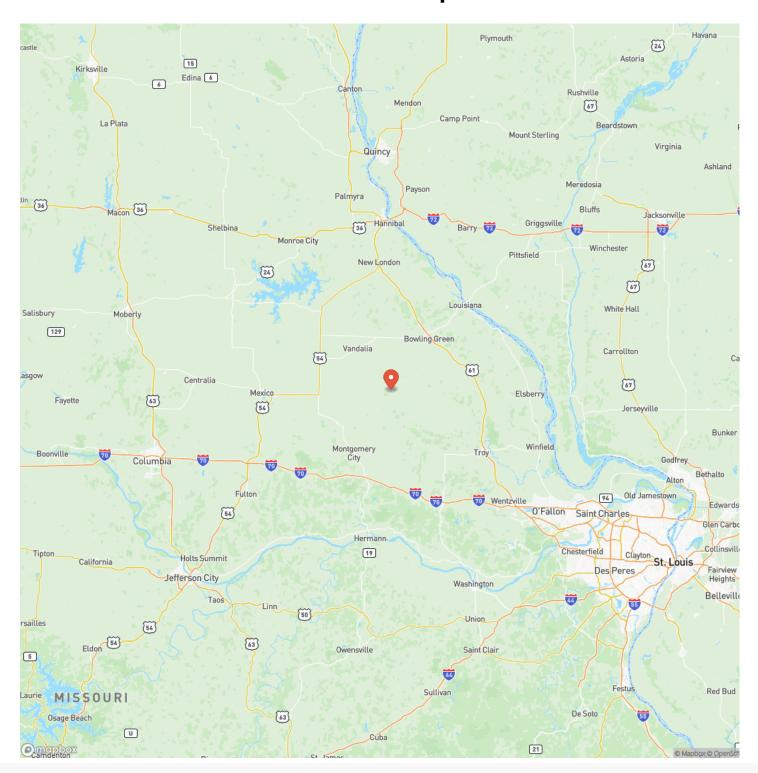


Locator Map



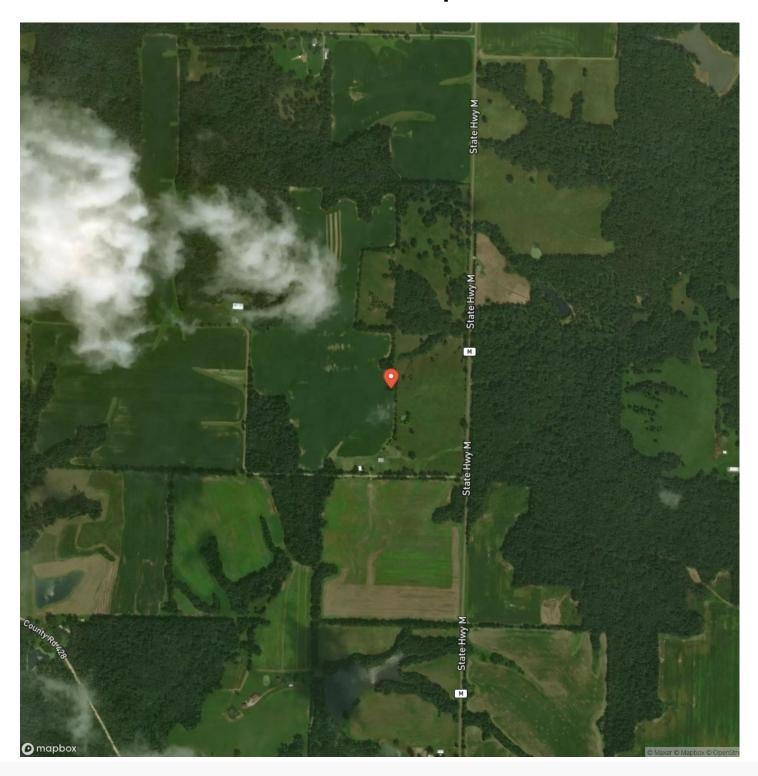


Locator Map





Satellite Map





Pike Paradise Middletown, MO / Pike County

LISTING REPRESENTATIVE For more information contact:



Representative

Hunter Hindman

Mobile

(636) 373-1509

Email

hunterh09@yahoo.com

Address

100 Chesterfield Parkway

City / State / Zip

Chesterfield, MO 63005

NOTES		



NOTES	
	_
	_
	_
	_
	_
	_
	_
	_
	_
	_
	_
	_
	_
	_
	_
	_
	_
	_
	_
	_



DISCLAIMERS

Information in this brochure is provided solely for information purposes and does not constitute an offer to sell or advertise real estate outside the states in which broker or agent licensed. The information presented has been obtained from sources deemed to be reliable, but is not guaranteed or warranted by the agent, broker, or the sellers of these properties. This offering is subject to errors, omissions, prior sale, price change, correction or withdrawal from the market without notice. All references to age, square footage, income, expenses, acreage, carrying capacity, and land classification, etc. are approximate. Prospective buyers are chargeable with and expected to conduct their own independent investigation of the information and the property and to rely only on those results. Sellers reserve the right to accept or reject any and all offers without liability to any buyer or cooperating broker.

Maps are provided for illustration purposes only, the accuracy is not warranted. Parcels on interactive maps are not adjusted to match aerial backgrounds. This information is for reference purposes only and is not a legal document. Data maps contain errors. The seller and seller's agent are making known to all potential buyers that there may be variations between the location of the existing fence lines and the legal description of the deeded property. Seller and seller's agent make no warranties with regard to the location of the fence lines in relationship to the deeded property lines, nor does the Seller make any warranties or representations with regard to the specific acreage contained within the fenced property lines. Seller is selling the property in an "as is" condition, which includes the location of the fences as they exist. Boundaries shown on the accompanying maps are approximate, based on county parcel data. The maps are not to scale. The accuracy of the maps is not guaranteed. Prospective buyers are encouraged to verify fence lines, deeded property lines and acreages using a licensed surveyor at their own expense.



Living The Dream Outdoor Properties 100 Chesterfield Parkway Chesterfield, MO 63005 (855) 289-3478 https://livingthedreamland.com/

