1550 Christina Ct. 1550 Christina Ct. Timnath, CO 80547

\$495,000 0.570± Acres Larimer County









1550 Christina Ct. Timnath, CO / Larimer County

SUMMARY

Address 1550 Christina Ct.

City, State Zip Timnath, CO 80547

County Larimer County

Type Lakefront, Undeveloped Land

Latitude / Longitude 40.566659 / -104.966321

Taxes (Annually) 15

Acreage 0.570

Price \$495,000

Property Website

https://www.landleader.com/property/1550-christina-ct-larimer-colorado/47000/









PROPERTY DESCRIPTION

Build your dream home just minutes away from Old Town Fort Collins! Enjoy living in rural Timnath, while still being 10 minutes away from all that Fort Collins has to offer. The property is located down the road from the new Timnath Middle High School and sports complex. The Kitchel Lake community will have a clubhouse, pool, and dock for recreational access to the 50+ acre Kitchel Reservoir. The property is served by the metro district's non-potable water system. The water tap fee listed includes ELCO's tap fee as well as the district's tap fee. There isn't an HOA. There is a \$1200 a year metro district fee.



1550 Christina Ct. Timnath, CO / Larimer County





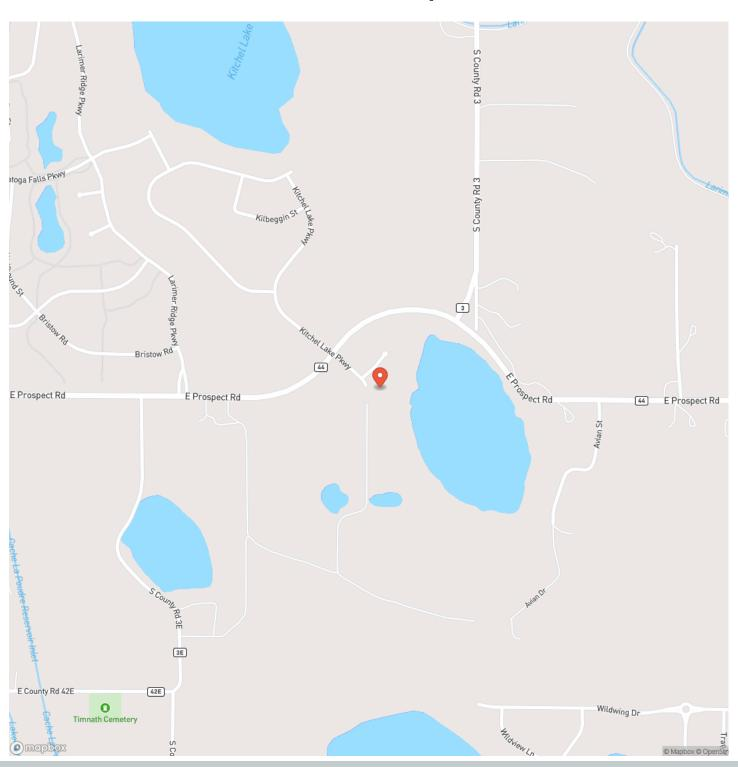






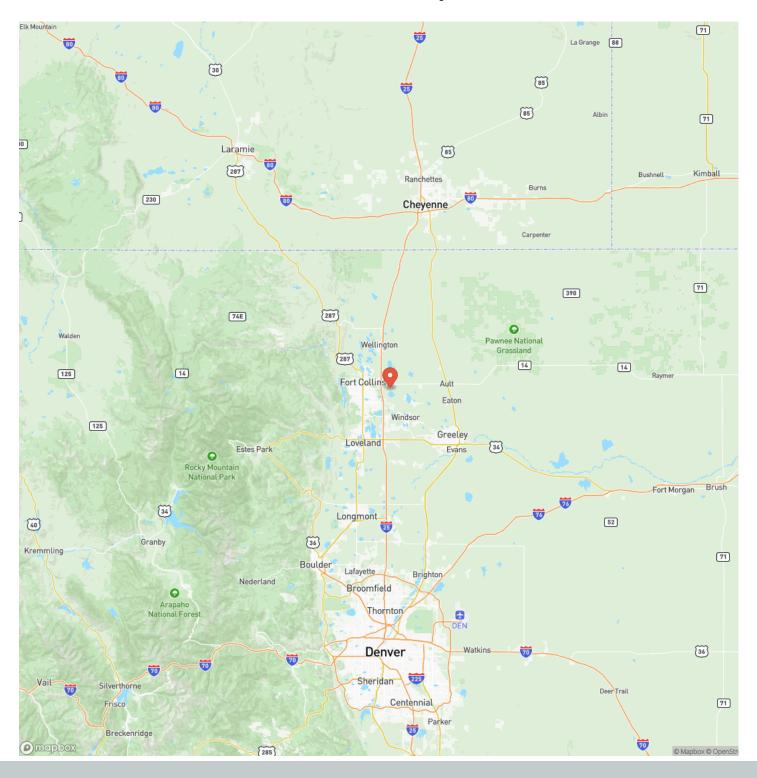








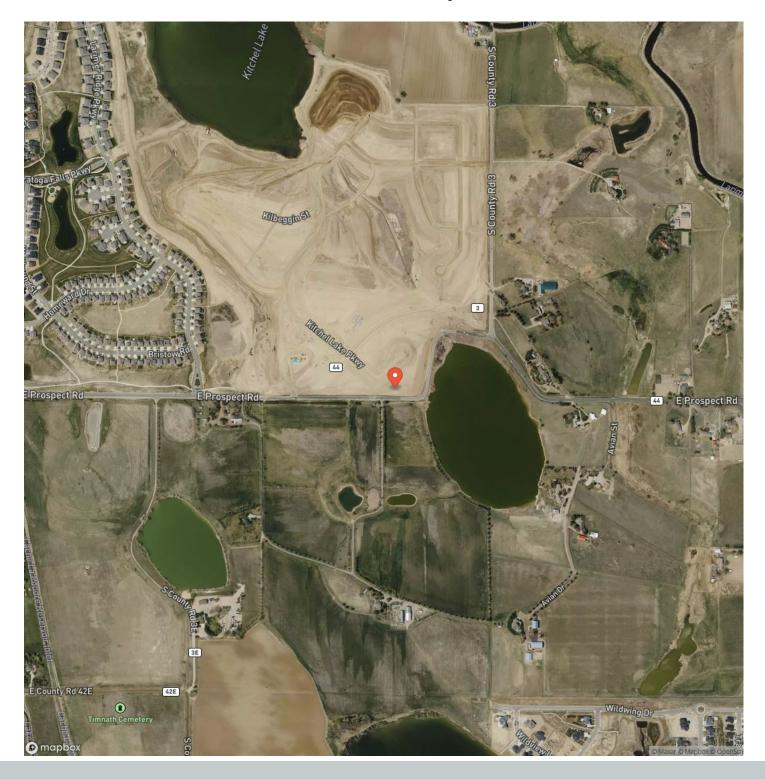
Locator Map





Locator Map

Satellite Map





LISTING REPRESENTATIVE For more information contact:



Representative Jena Martindale

Mobile (970) 691-0752

Email Jenamrealtor@gmail.com

Address 5257 School House Dr.

City / State / Zip Timnath, CO 80547

<u>NOTES</u>





<u>NOTES</u>

DISCLAIMERS

Information in this brochure is provided solely for information purposes and does not constitute an offer to sell or advertise real estate outside the states in which broker or agent licensed. The information presented has been obtained from sources deemed to be reliable, but is not guaranteed or warranted by the agent, broker, or the sellers of these properties. This offering is subject to errors, omissions, prior sale, price change, correction or withdrawal from the market without notice. All references to age, square footage, income, expenses, acreage, carrying capacity, and land classification, etc. are approximate. Prospective buyers are chargeable with and expected to conduct their own independent investigation of the information and the property and to rely only on those results. Sellers reserve the right to accept or reject any and all offers without liability to any buyer or cooperating broker.

Maps are provided for illustration purposes only, the accuracy is not warranted. Parcels on interactive maps are not adjusted to match aerial backgrounds. This information is for reference purposes only and is not a legal document. Data maps contain errors. The seller and seller's agent are making known to all potential buyers that there may be variations between the location of the existing fence lines and the legal description of the deeded property. Seller and seller's agent make no warranties with regard to the location of the fence lines in relationship to the deeded property lines, nor does the Seller make any warranties or representations with regard to the specific acreage contained within the fenced property lines. Seller is selling the property in an "as is" condition, which includes the location of the fences as they exist. Boundaries shown on the accompanying maps are approximate, based on county parcel data. The maps are not to scale. The accuracy of the maps is not guaranteed. Prospective buyers are encouraged to verify fence lines, deeded property lines and acreages using a licensed surveyor at their own expense.



J. Co Real Estate 5257 School House Dr. Timnath, CO 80547 (970) 691-0752

