Cottage in the Osage Valley 69 County Road 933 Alpena, AR 72611 \$137,500 1.910± Acres Carroll County









Cottage in the Osage Valley Alpena, AR / Carroll County

SUMMARY

Address

69 County Road 933

City, State Zip

Alpena, AR 72611

County

Carroll County

Type

Residential Property

Latitude / Longitude

36.181668 / -93.403427

Taxes (Annually)

300

Dwelling Square Feet

165C

Bedrooms / Bathrooms

3/1

Acreage

1.910

Price

\$137,500 **Property Website**

https://living the dreamland.com/property/cottage-in-the-osage-valley-carroll-arkans as/46763/









Cottage in the Osage Valley Alpena, AR / Carroll County

PROPERTY DESCRIPTION

Cottage/farmhouse in perfect location for someone who enjoys the country living and outdoor recreational opportunities of rural NWA. House sits less than 30 minutes from Harrison, Huntsville, Green Forest,

Berryville, Kings River, War Eagle River. 40 minutes to Eureka/Beaver Lake .Less than 20 to the Buffalo River. Less than 1 hour to Springdale. House is built on a concrete and block foundation with a post frame

design on white oak Timbers. The home is at the base of a north slope with tons of shade in the afternoon and evening helping keep utilities low. Mountain view looking across the fertile Osage bottoms. 16x22

shop, 6x32 front porch, 8x16 back patio and side patio, 18x30 carport. Cellar/safe room accessed from the kitchen. 1673 sq ft. Drywall, elec, plumbing, insulation, well pressure tank, water heater, gas heaters,

wood stove, masoned chimney all less than 5 years old. 3rd bedroom is upstairs. Home has electric, natural gas and well water. No central A/c but window unit/ gas heaters do great. There are no washer and dryer hookups. Hot water, cold water, existing drain line and exterior wall are all located in the water closet next to the kitchen. Hookups, drain and dryer vent could be added easily in the water closet. House has been significantly cleaned out since pictures.



Cottage in the Osage Valley Alpena, AR / Carroll County







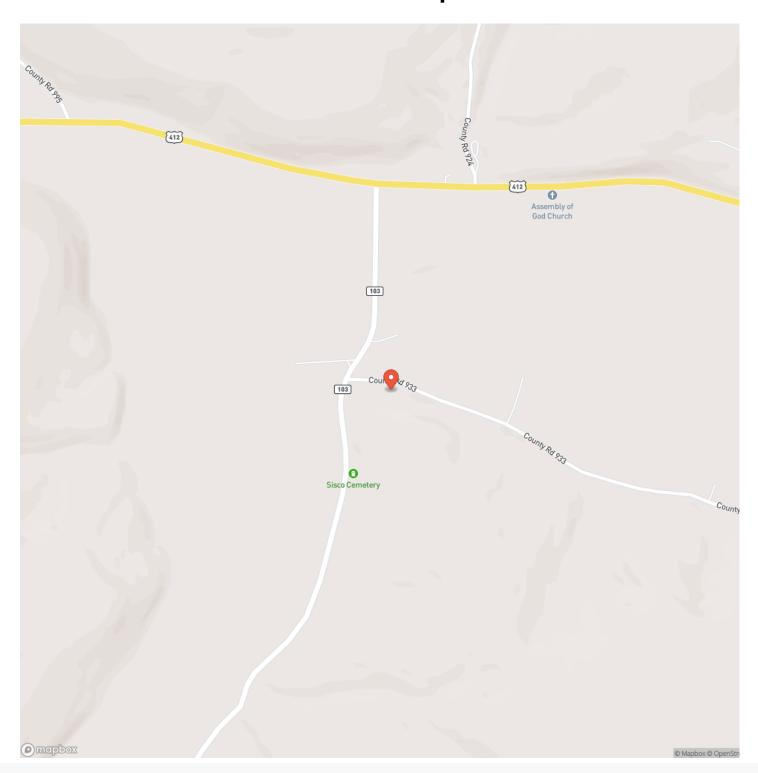






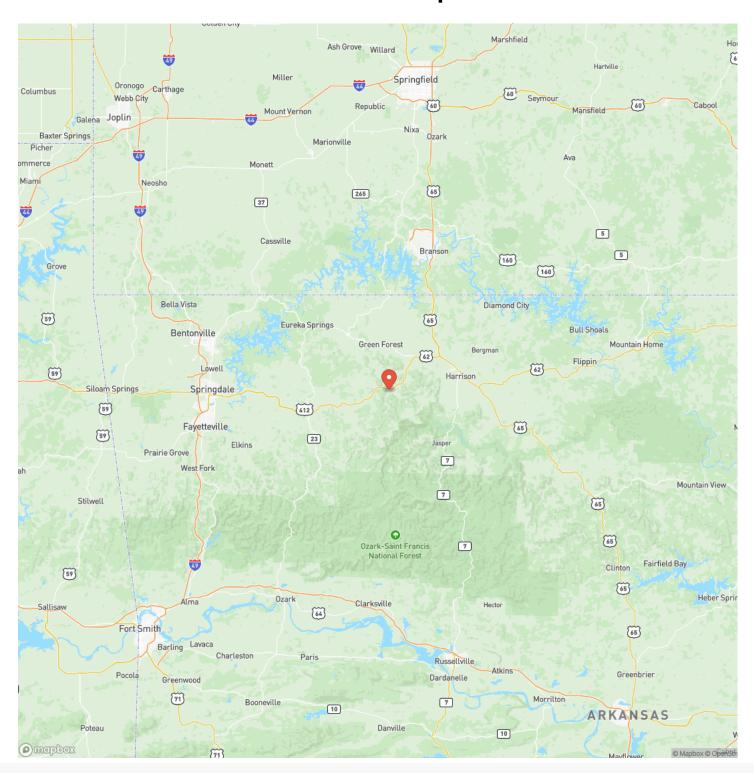


Locator Map



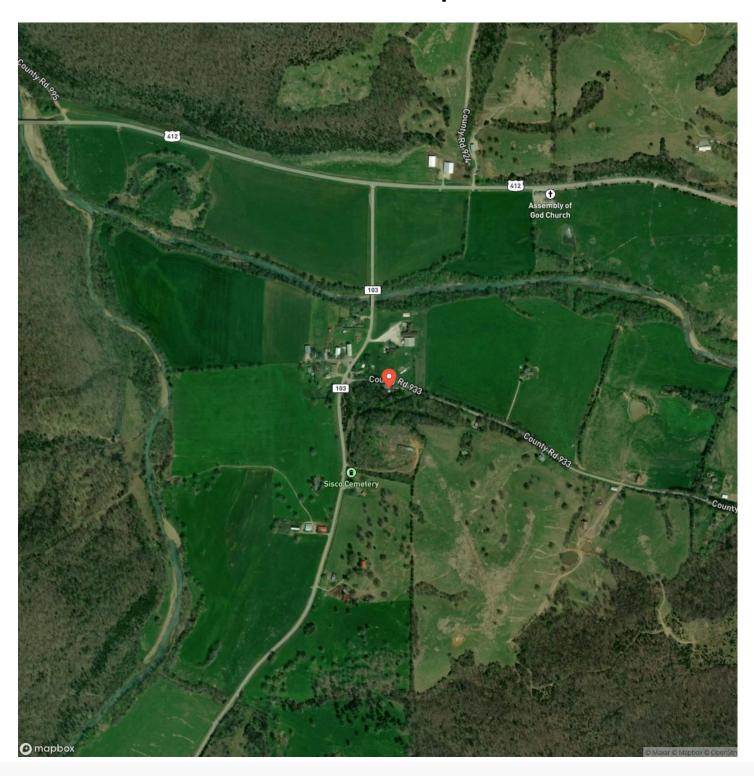


Locator Map





Satellite Map





Cottage in the Osage Valley Alpena, AR / Carroll County

LISTING REPRESENTATIVE For more information contact:



Representative

Ryan Harris

Mobile

(405) 990-4889

Office

(405) 990-4889

Email

ryanharris@livingthedreamland.com

Address

City / State / Zip

Rogers, AR 72756

<u>NOTES</u>		



NOTES	
	_
	_
	_
	_
	_
	_
	_
	_
	_
	_
	_
	_
	_
	_
	_
	_
	_
	_
	_
	_



DISCLAIMERS

Information in this brochure is provided solely for information purposes and does not constitute an offer to sell or advertise real estate outside the states in which broker or agent licensed. The information presented has been obtained from sources deemed to be reliable, but is not guaranteed or warranted by the agent, broker, or the sellers of these properties. This offering is subject to errors, omissions, prior sale, price change, correction or withdrawal from the market without notice. All references to age, square footage, income, expenses, acreage, carrying capacity, and land classification, etc. are approximate. Prospective buyers are chargeable with and expected to conduct their own independent investigation of the information and the property and to rely only on those results. Sellers reserve the right to accept or reject any and all offers without liability to any buyer or cooperating broker.

Maps are provided for illustration purposes only, the accuracy is not warranted. Parcels on interactive maps are not adjusted to match aerial backgrounds. This information is for reference purposes only and is not a legal document. Data maps contain errors. The seller and seller's agent are making known to all potential buyers that there may be variations between the location of the existing fence lines and the legal description of the deeded property. Seller and seller's agent make no warranties with regard to the location of the fence lines in relationship to the deeded property lines, nor does the Seller make any warranties or representations with regard to the specific acreage contained within the fenced property lines. Seller is selling the property in an "as is" condition, which includes the location of the fences as they exist. Boundaries shown on the accompanying maps are approximate, based on county parcel data. The maps are not to scale. The accuracy of the maps is not guaranteed. Prospective buyers are encouraged to verify fence lines, deeded property lines and acreages using a licensed surveyor at their own expense.



Living The Dream Outdoor Properties 100 Chesterfield Parkway Chesterfield, MO 63005 (855) 289-3478 https://livingthedreamland.com/

