Maries 116 TBD Highway V Vienna, MO 65582

\$348,000 116± Acres Maries County









Maries 116

Vienna, MO / Maries County

SUMMARY

Address

TBD Highway V

City, State Zip

Vienna, MO 65582

County

Maries County

Турє

Hunting Land, Recreational Land

Latitude / Longitude

38.1211 / -92.0412

Taxes (Annually)

51

Acreage

116

Price

\$348,000

Property Website

https://livingthedreamland.com/property/maries-116-maries-missouri/44153/









PROPERTY DESCRIPTION

Welcome to the Maries 116 tract. This is a rare opportunity to own a piece of paradise located in a highly sought out area in Maries County. This 116+/- acres is nestled in at the junction of Hwy V & Hwy N, offering convenience and easy access to the property. The gentle topography allows for the full utilization of the property and provides areas suited to build your dream home. A hunters dream of chasing rutting bucks in the fall and gobbling toms in the spring will surely come to fruition with this property. Two wet weather creeks meander through the landscape on two edges of this wooded utopia. Whether you envision a rustic retreat, a hunting sanctuary or a canvas for your outdoor aspirations, this Maries county gem invites you to create your own haven in the heart of nature.

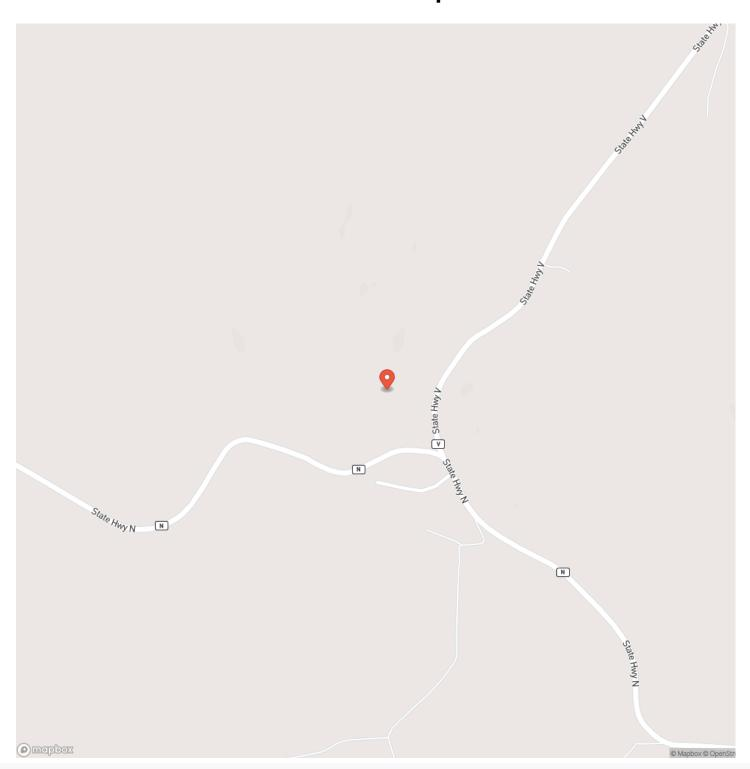


Maries 116 Vienna, MO / Maries County



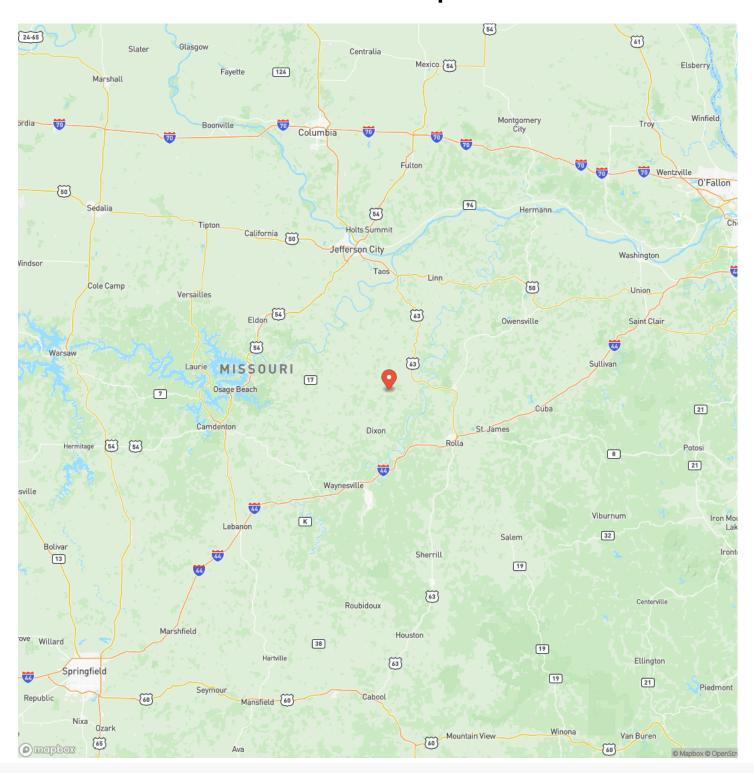


Locator Map






Locator Map





Satellite Map





LISTING REPRESENTATIVE For more information contact:



Representative

Joey Kidwell

Mobile

(573) 202-4068

Emai

joey@livingthedreamland.com

Address

515 S. Franklin St.

City / State / Zip

Cuba, MO 65453

<u>NOTES</u>	



NOTES	
	_
	_
	_
	_
	_
	_
	_
	_
	_
	_
	_
	_
	_
	_
	_
	_
	_
	_
	_
	_



DISCLAIMERS

Information in this brochure is provided solely for information purposes and does not constitute an offer to sell or advertise real estate outside the states in which broker or agent licensed. The information presented has been obtained from sources deemed to be reliable, but is not guaranteed or warranted by the agent, broker, or the sellers of these properties. This offering is subject to errors, omissions, prior sale, price change, correction or withdrawal from the market without notice. All references to age, square footage, income, expenses, acreage, carrying capacity, and land classification, etc. are approximate. Prospective buyers are chargeable with and expected to conduct their own independent investigation of the information and the property and to rely only on those results. Sellers reserve the right to accept or reject any and all offers without liability to any buyer or cooperating broker.

Maps are provided for illustration purposes only, the accuracy is not warranted. Parcels on interactive maps are not adjusted to match aerial backgrounds. This information is for reference purposes only and is not a legal document. Data maps contain errors. The seller and seller's agent are making known to all potential buyers that there may be variations between the location of the existing fence lines and the legal description of the deeded property. Seller and seller's agent make no warranties with regard to the location of the fence lines in relationship to the deeded property lines, nor does the Seller make any warranties or representations with regard to the specific acreage contained within the fenced property lines. Seller is selling the property in an "as is" condition, which includes the location of the fences as they exist. Boundaries shown on the accompanying maps are approximate, based on county parcel data. The maps are not to scale. The accuracy of the maps is not guaranteed. Prospective buyers are encouraged to verify fence lines, deeded property lines and acreages using a licensed surveyor at their own expense.



Living The Dream Outdoor Properties 515 S. Franklin St Cuba, MO 65453 (855) 289-3478 https://livingthedreamland.com/

