Cabin and 10 Tract 1 8605 Hillsboro Road Bonne Terre, MO 63628

\$119,900 10± Acres St. Francois County









Cabin and 10 Tract 1 Bonne Terre, MO / St. Francois County

SUMMARY

Address

8605 Hillsboro Road

City, State Zip

Bonne Terre, MO 63628

County

St. Francois County

Type

Hunting Land, Recreational Land

Latitude / Longitude

37.964 / -90.4758

Taxes (Annually)

15

Acreage

10

Price


\$119,900

Property Website

https://livingthedreamland.com/property/cabin-and-10-tract-1-st-francois-missouri/41832/









Cabin and 10 Tract 1 Bonne Terre, MO / St. Francois County

PROPERTY DESCRIPTION

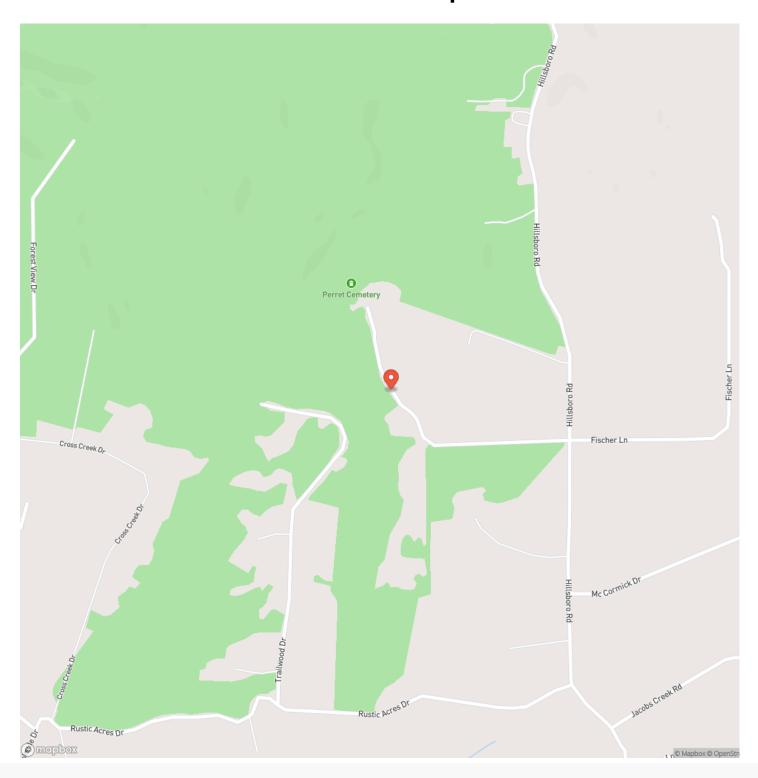
This 10 acres of prime northern St. Francois County land has cabin with a loft overlooking a stocked pond, while still being away from the hustle and bustle. Hunting and recreation property also just a throw away from St Francios state park. There are no restrictions. A great population of deer, turkey, small game can be found on the property. All within a few miles and minutes from shopping, dining and entertainment in Farmington and surrounding St. Francois communities.





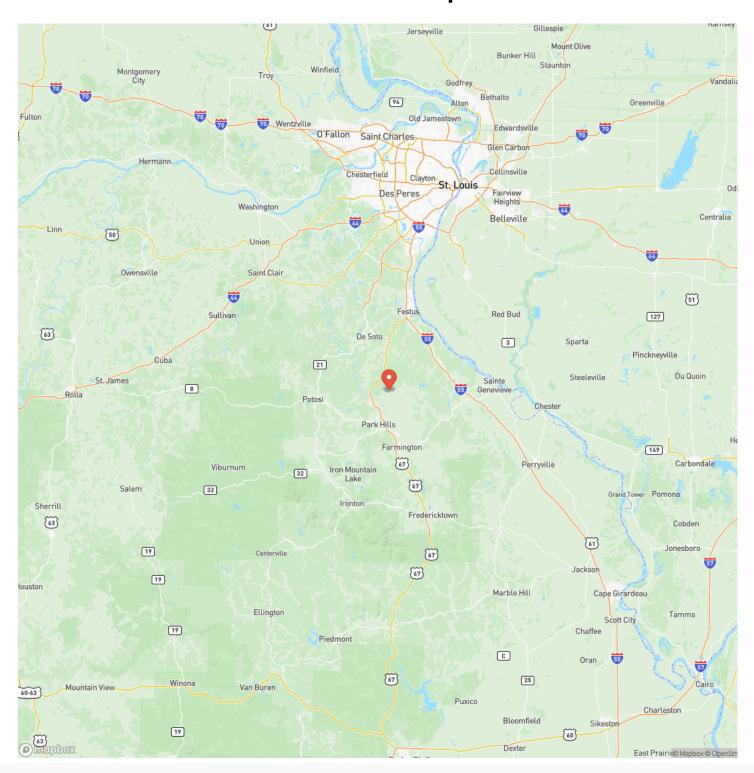


Locator Map



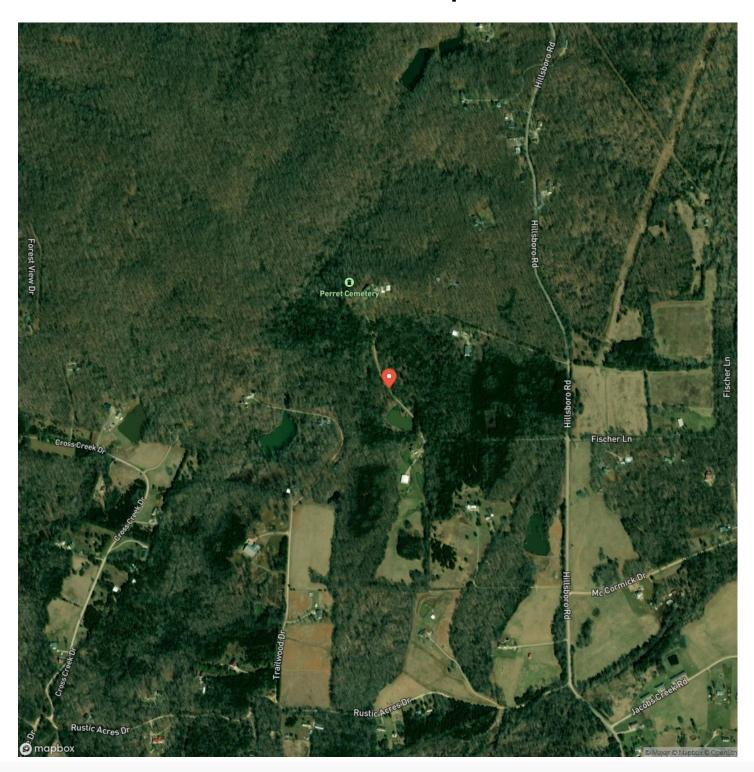


Locator Map





Satellite Map





Cabin and 10 Tract 1 Bonne Terre, MO / St. Francois County

LISTING REPRESENTATIVE For more information contact:



Representative

Lance Cureton

Mobile

(573) 561-4400

Email

lance@livingthedreamland.com

Address

515 S. Franklin St.

City / State / Zip

Cuba, MO 65453

NOTES			
-			



<u>NOTES</u>	



DISCLAIMERS

Information in this brochure is provided solely for information purposes and does not constitute an offer to sell or advertise real estate outside the states in which broker or agent licensed. The information presented has been obtained from sources deemed to be reliable, is not guaranteed or warranted by the agent, broker, or the sellers of these properties. This offering is subject to errors, omissions, prior sale, price change, correction or withdrawal from the market without notice. All references to age, square footage, income, expenses, acreage, carrying capacity, and land classification, etc. are approximate. Prospective buyers are chargeable with and expected to conduct their own independent investigation of the information and the property and to rely only on those results. Sellers reserve the right to acc or reject any and all offers without liability to any buyer or cooperating broker.

Maps are provided for illustration purposes only, the accuracy is not warranted. Parcels on interactive maps are not adjusted to match as backgrounds. This information is for reference purposes only and is not a legal document. Data maps contain errors. The seller and selle agent are making known to all potential buyers that there may be variations between the location of the existing fence lines and the lega description of the deeded property. Seller and seller's agent make no warranties with regard to the location of the fence lines in relations to the deeded property lines, nor does the Seller make any warranties or representations with regard to the specific acreage contained within the fenced property lines. Seller is selling the property in an "as is" condition, which includes the location of the fences as they exis Boundaries shown on the accompanying maps are approximate, based on county parcel data. The maps are not to scale. The accuracy o the maps is not guaranteed. Prospective buyers are encouraged to verify fence lines, deeded property lines and acreages using a license surveyor at their own expense.



Living The Dream Outdoor Properties 515 S. Franklin St Cuba, MO 65453 (855) 289-3478 https://livingthedreamland.com/

