Troutdale Cabin 1277 Troutdale Road West Forks, ME 04985 **\$259,000** 1.750± Acres Somerset County







MORE INFO ONLINE:

Troutdale Cabin West Forks, ME / Somerset County

SUMMARY

Address 1277 Troutdale Road

City, State Zip West Forks, ME 04985

County Somerset County

Type Lakefront, Single Family, Residential Property

Latitude / Longitude 45.271784 / -69.8319

Taxes (Annually) 826

HOA (Annually) 75

Dwelling Square Feet 1536

Acreage 1.750

Price \$259,000

Property Website

https://www.landleader.com/property/troutdale-cabin-somersetmaine/40878/









PROPERTY DESCRIPTION

This is a rare opportunity to own a cabin on Lake Moxie. This enchanting lake is epitomized by the loons which will serenade you to sleep every night. Experience beautiful sunrises over Moxie Bald Mountain as you sip your coffee hear the red squirrels play in the forest, a bald eagle swoop down and catch a fish, or a yearling moose wander past. Enjoy peaceful strolls along the lakeshore or paddle your cance or kayak to an uninhabited island for a picnic or Catch brook trout, salmon, smallmouth bass and white perch right in front of your camp. For the hunter there are opportunities for deer, black bear, or ruffed grouse. Whitewater rafting on the Kennebec River, and other adventures available with several professional outfitters in The Forks just 10 miles away. Several scenic waterfalls are nearby including 90 foot Moxie Falls. This charming cabin was built buy the seller with off grid vacationing in mind. Lake we pumped to a cistern for washing with a permitted gray water system. The privy has a chemical toilet but there is a 'shovel ready' septic design available. Drinking water is from bottled water or one of the local springs. New construc on Lake Moxie is rarely available so this won't last long.

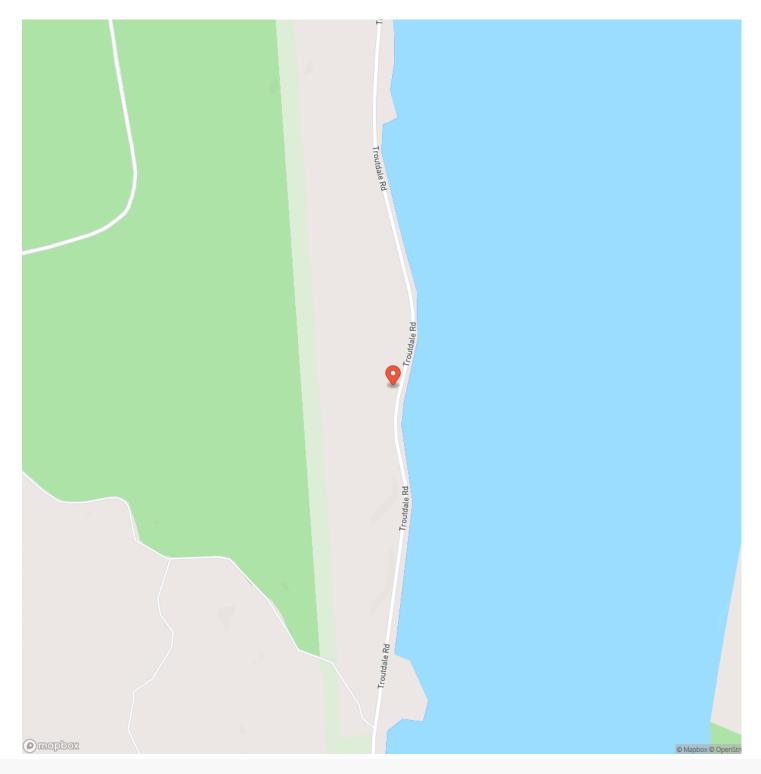






MORE INFO ONLINE:

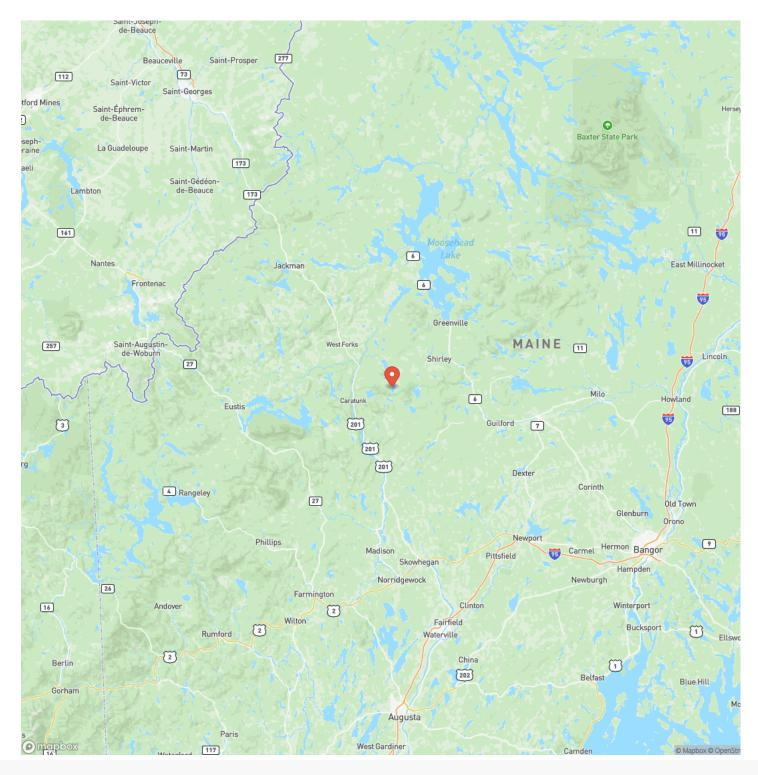
Locator Map






MORE INFO ONLINE:

Locator Map





Satellite Map





MORE INFO ONLINE:

LISTING REPRESENTATIVE For more information contact:



Representative

Mark Leathers

Mobile (207) 356-4388

Email mark@maineoutdoorproperties.net

Address 458 Main Street

City / State / Zip Bangor, ME 04401

<u>NOTES</u>



MORE INFO ONLINE:

NOTES		



DISCLAIMERS

Information in this brochure is provided solely for information purposes and does not constitute an offer to sell or advertise real estate outside the states in which broker or agent licensed. The information presented has been obtained from sources deemed to be reliable, is not guaranteed or warranted by the agent, broker, or the sellers of these properties. This offering is subject to errors, omissions, prior sale, price change, correction or withdrawal from the market without notice. All references to age, square footage, income, expenses, acreage, carrying capacity, and land classification, etc. are approximate. Prospective buyers are chargeable with and expected to conduct their own independent investigation of the information and the property and to rely only on those results. Sellers reserve the right to acc or reject any and all offers without liability to any buyer or cooperating broker.

Maps are provided for illustration purposes only, the accuracy is not warranted. Parcels on interactive maps are not adjusted to match at backgrounds. This information is for reference purposes only and is not a legal document. Data maps contain errors. The seller and selle agent are making known to all potential buyers that there may be variations between the location of the existing fence lines and the lega description of the deeded property. Seller and seller's agent make no warranties with regard to the location of the fence lines in relations to the deeded property lines, nor does the Seller make any warranties or representations with regard to the specific acreage contained within the fenced property lines. Seller is selling the property in an "as is" condition, which includes the location of the fences as they exis Boundaries shown on the accompanying maps are approximate, based on county parcel data. The maps are not to scale. The accuracy o the maps is not guaranteed. Prospective buyers are encouraged to verify fence lines, deeded property lines and acreages using a license surveyor at their own expense.



Maine Outdoor Properties Team at Realty of Maine 458 Main St Bangor, ME 04401 (207) 852-7577 MaineOutdoorProperties.net

