
Baccala Ranch Vina, CA 96092 **\$2,999,999** 5,956.060± Acres Tehama County



MORE INFO ONLINE:



californiaoutdoorproperties.com

Baccala Ranch Vina, CA / Tehama County

SUMMARY

City, State Zip Vina, CA 96092

County Tehama County

Type Hunting Land, Ranches, Timberland, Recreational Land

Latitude / Longitude 39.932552 / -122.054131

Acreage 5,956.060

Price \$2,999,999

Property Website

https://www.landleader.com/property/baccala-ranch-tehama-california/37883







MORE INFO ONLINE:



californiaoutdoorproperties.com

PROPERTY DESCRIPTION

The 5,956-acre Baccala Ranch is on the market for the first time in 130 years. Having been owned by the same family since 1893, the ranch has been a working cattle ranch for over a century. The terrain varies in elevation between 1,000 feet to 2,800 feet and is characterized by timberland, flat ground, rolling hills, steep cliffs, and rocky areas. From various lookout points, Mt. Shasta and the surrounding areas are visible in beautiful detail. Currently, the ranch is leased out to run about 150 pair for the season. There are three hunting cabins, a bunkhouse, and outbuildings; some are in need of TLC. Water comes from several springs, wells, and three creeks. In addition to running cattle, the ranch is an excellent recreational property, teeming with wildlife. The area is known for trophy deer hunting and the ranch is leased out for hunting. The Lassen National Forest borders the northern part of the ranch for even more recreational activities. Most of the ranch is in the Williamson Act, which lowers property taxes.

PROPERTY HIGHLIGHTS:

- 5,956.06 total acres
- 5,692.06 acres in the Williamson Act for lower taxes
- In the same family since 1893; first time for sale since
- A working cattle ranch for over 100 years
- Runs about 150 pair for the season
- Currently leased out to graze cattle & for hunting
- Excellent recreation with deer, turkey, quail, and dove
- The area is known for trophy deer hunting
- Hunt, horseback, ATV, or hike
- Three Creeks: Zimmerman Creek, Pine Creek (blue line creek), & Campbell Creek
- Additional water: several springs & wells
- Improvements: three hunting cabins, a bunkhouse, and outbuildings
- Some buildings will need TLC
- Borders the Lassen National Forest on the northern part of ranch



MORE INFO ONLINE:

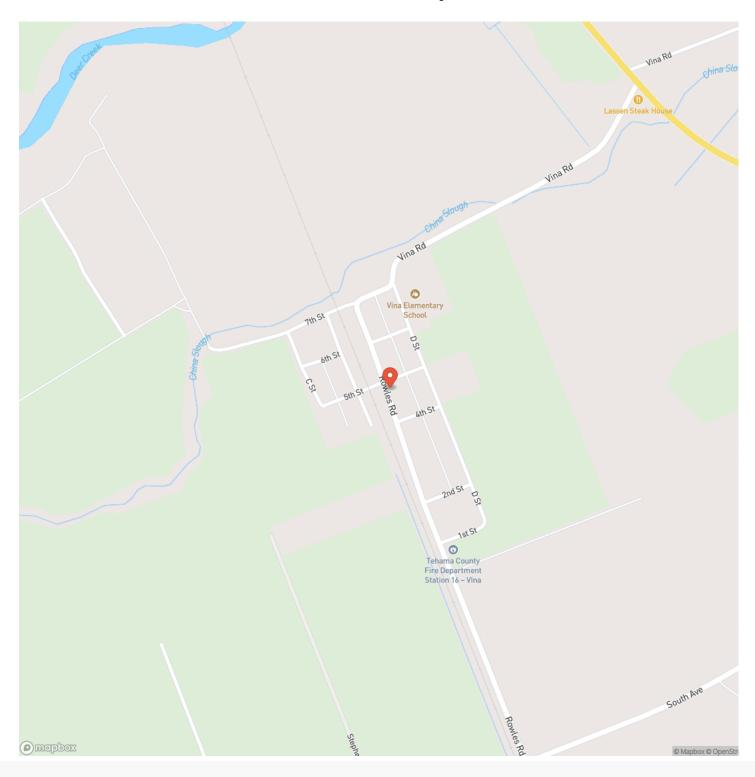
3

Baccala Ranch Vina, CA / Tehama County



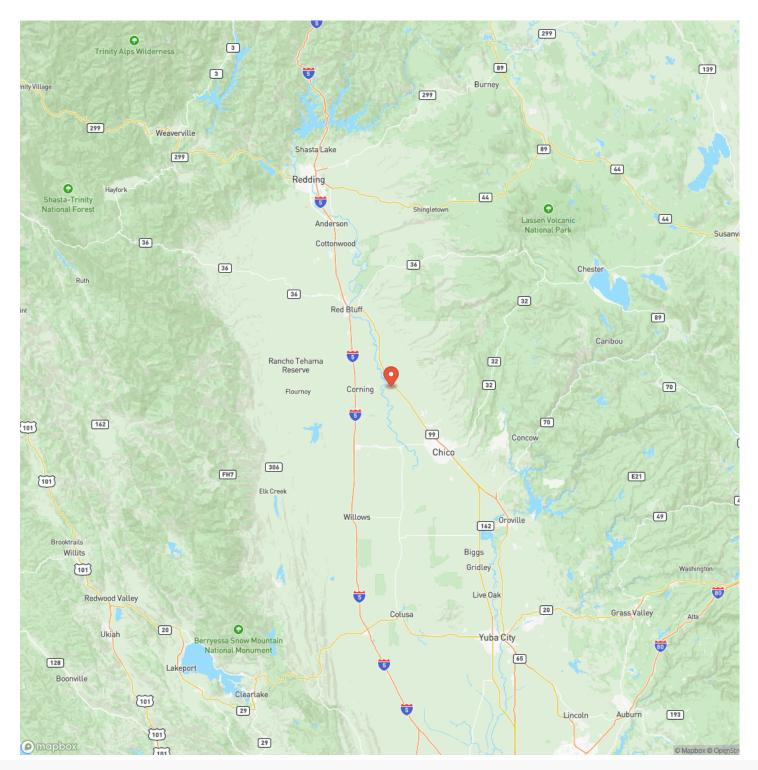


Locator Map





Locator Map





Satellite Map





MORE INFO ONLINE:

californiaoutdoorproperties.com

LISTING REPRESENTATIVE For more information contact:



Representative

Todd Renfrew

Mobile (707) 455-4444

Email info@caoutdoorproperties.com

Address 707 Merchant St.Suite 100

City / State / Zip Vacaville, CA 95688

<u>NOTES</u>



| <u>NOTES</u> | | | |
|--------------|--|--|--|
| | | | |
| | | | |
| | | | |
| | | | |
| | | | |
| | | | |
| | | | |
| | | | |
| | | | |
| | | | |
| | | | |
| | | | |
| | | | |
| | | | |
| | | | |
| | | | |
| | | | |
| | | | |
| | | | |
| | | | |
| | | | |
| | | | |
| | | | |
| | | | |

DISCLAIMERS

Information in this brochure is provided solely for information purposes and does not constitute an offer to sell or advertise real estate outside the states in which broker or agent licensed. The information presented has been obtained from sources deemed to be reliable, but is not guaranteed or warranted by the agent, broker, or the sellers of these properties. This offering is subject to errors, omissions, prior sale, price change, correction or withdrawal from the market without notice. All references to age, square footage, income, expenses, acreage, carrying capacity, and land classification, etc. are approximate. Prospective buyers are chargeable with and expected to conduct their own independent investigation of the information and the property and to rely only on those results. Sellers reserve the right to accept or reject any and all offers without liability to any buyer or cooperating broker.

Maps are provided for illustration purposes only, the accuracy is not warranted. Parcels on interactive maps are not adjusted to match aerial backgrounds. This information is for reference purposes only and is not a legal document. Data maps contain errors. The seller and seller's agent are making known to all potential buyers that there may be variations between the location of the existing fence lines and the legal description of the deeded property. Seller and seller's agent make no warranties with regard to the location of the fence lines in relationship to the deeded property lines, nor does the Seller make any warranties or representations with regard to the specific acreage contained within the fenced property lines. Seller is selling the property in an "as is" condition, which includes the location of the fences as they exist. Boundaries shown on the accompanying maps are approximate, based on county parcel data. The maps are not to scale. The accuracy of the maps is not guaranteed. Prospective buyers are encouraged to verify fence lines, deeded property lines and acreages using a licensed surveyor at their own expense.



California Outdoor Properties, Inc Serving California Vacaville, CA 95688 (707) 455-4444 californiaoutdoorproperties.com

