White River Run White River Run II Guion, AR 72540

\$42,500 1.120± Acres Izard County







White River Run Guion, AR / Izard County

SUMMARY

Address

White River Run II

City, State Zip

Guion, AR 72540

County

Izard County

Type

Recreational Land

Latitude / Longitude

35.8948 / -91.9099

Acreage

1.120

Price

\$42,500

Property Website

https://livingthedreamland.com/property/white-river-run-izard-arkansas/35908/










White River Run Guion, AR / Izard County

PROPERTY DESCRIPTION

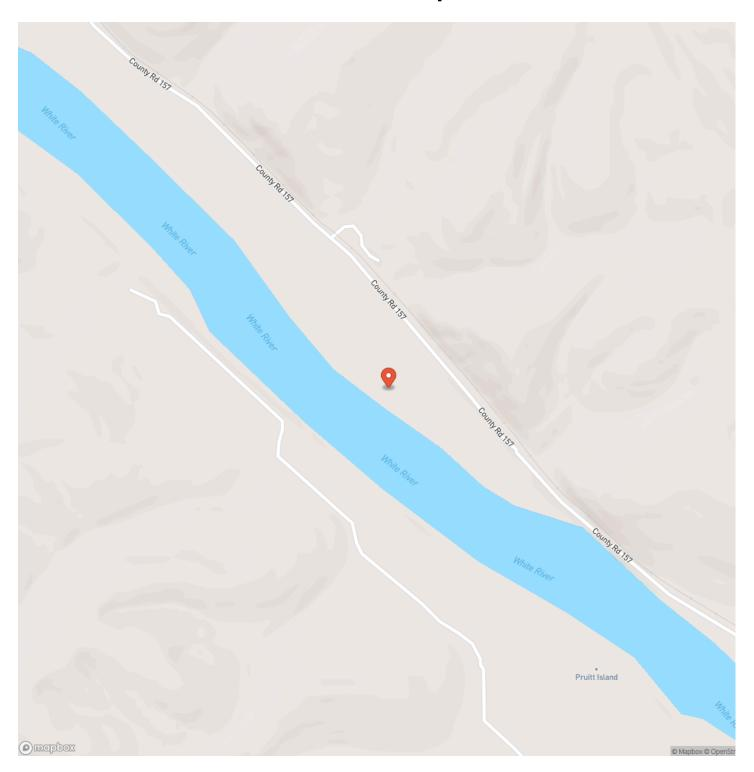
Are you looking for the perfect weekend getaway location? You need to see this beautiful river front lot! Located approx 2.5 miles South of the Arkansas Game & Fish boat ramp and the famous sandwich shop in Guion, this lot offers a quiet setting with beautiful views on the White River.





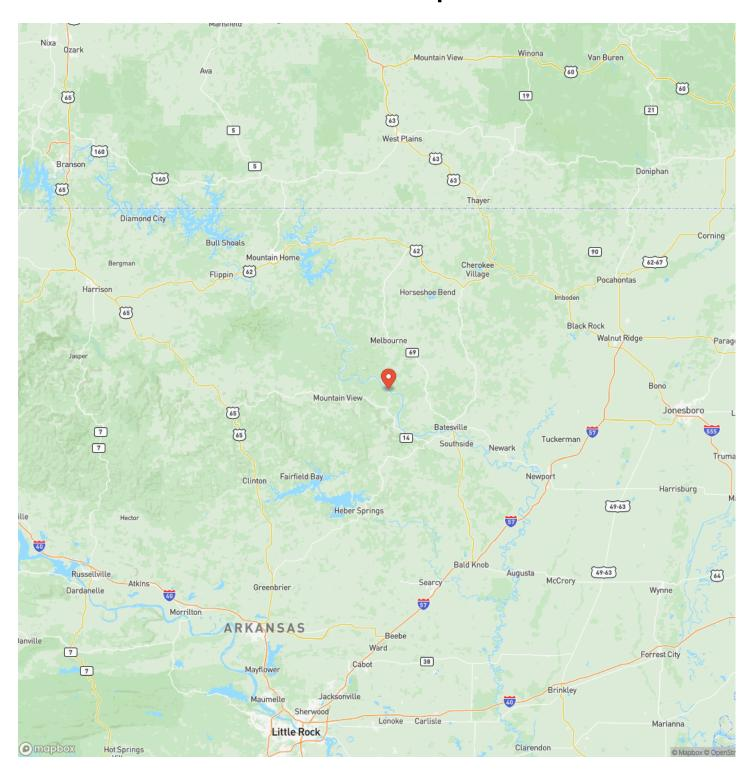


Locator Map






Locator Map





Satellite Map





White River Run Guion, AR / Izard County

LISTING REPRESENTATIVE For more information contact:



Representative

Brian Jean

Mobile

(870) 421-5264

Email

Brian@livingthedreamland.com

Address

6485 N Service Road

City / State / Zip

Leasburg, MO 65535

<u>NOTES</u>		
		_



<u>IOTES</u>	



DISCLAIMERS

Information in this brochure is provided solely for information purposes and does not constitute an offer to sell or advertise real estate outside the states in which broker or agent licensed. The information presented has been obtained from sources deemed to be reliable, but is not guaranteed or warranted by the agent, broker, or the sellers of these properties. This offering is subject to errors, omissions, prior sale, price change, correction or withdrawal from the market without notice. All references to age, square footage, income, expenses, acreage, carrying capacity, and land classification, etc. are approximate. Prospective buyers are chargeable with and expected to conduct their own independent investigation of the information and the property and to rely only on those results. Sellers reserve the right to accept or reject any and all offers without liability to any buyer or cooperating broker.

Maps are provided for illustration purposes only, the accuracy is not warranted. Parcels on interactive maps are not adjusted to match aerial backgrounds. This information is for reference purposes only and is not a legal document. Data maps contain errors. The seller and seller's agent are making known to all potential buyers that there may be variations between the location of the existing fence lines and the legal description of the deeded property. Seller and seller's agent make no warranties with regard to the location of the fence lines in relationship to the deeded property lines, nor does the Seller make any warranties or representations with regard to the specific acreage contained within the fenced property lines. Seller is selling the property in an "as is" condition, which includes the location of the fences as they exist. Boundaries shown on the accompanying maps are approximate, based on county parcel data. The maps are not to scale. The accuracy of the maps is not guaranteed. Prospective buyers are encouraged to verify fence lines, deeded property lines and acreages using a licensed surveyor at their own expense.



MORE INFO ONLINE:

Living The Dream Outdoor Properties 6484 North Service Rd. Leasburg, MO 65535 (855) 289-3478 https://livingthedreamland.com/

